Entry #: 529686 12/15/2020 10:31 AM NOTICE

Page: 1 of 8

FEE: \$40.00 BY: RANCH 77, LC Jerry Houghton, Tooele County, Recorder

WHEN RECORDED MAIL TO:

Ranch 77, LC C/O Kenneth G. Hansen 2694 Oakwood Dr. Bountiful, Utah 84010

Amended Notice of Easement

Ranch 77, LC, a Utah Limited Liability Company, with its principle office at 3112 West 350 North, Layton, Utah 84041, prepared a Notice of Easement dated April 7, 2020 and recorded said Notice on May 6, 2020 in the office of the Tooele County Recorder as Entry Number 509552.

Since recording the recording of the document Ranch 77 has received information clarifying the location of the water line and its location relative to several of the parcels acknowledged in the original recorded document and the intent of this Amended Notice of Easement is notify the public and other interested parties of the easement location.

For information and abstracting purposes, the parcel numbers referenced on the recorded Notice of Easement were as follows:

06-017-C-0016

06-017-C-0029

06-017-C-0028

06-017-C-00RR

06-017-C-0027

06-017-B-0035

06-017-A-0032

06-017-A-0018

Attached as Exhibits to this document are the drawings and descriptions as prepared by the engineer.

Entry: 529686 Page 2 of 8

	Notice dated this, 2020
	Ranch 77, LC
4	By: Kenneth G. Hansen, Trustee Member of Ranch 77, LC
	STATE OF Utah) SS. County of)
	The foregoing instrument was acknowledged before me this
	the Member of Ranch 77, LC
_	NOTARY PUBLIC Commission Expires: Commission # 701370 Residing at: TERESA YOUNG Notary Public, State of Utah Commission # 701370 My Commission Expires On July 17, 2022

Entry: 529686 Page 3 of 8


EXHIBIT A

A PARCEL OF LAND BEING LOCATED IN THE SOUTHWEST QUARTER OF SECTION 12 AND THE NORTHWEST QUARTER OF SECTION 13, TOWNSHIP 4 SOUTH, RANGE 5 WEST, SALT LAKE BASE AND MERIDIAN, FOR AN EXISTING HOLDING POND BEING DESCRIBED AS FOLLOWS:

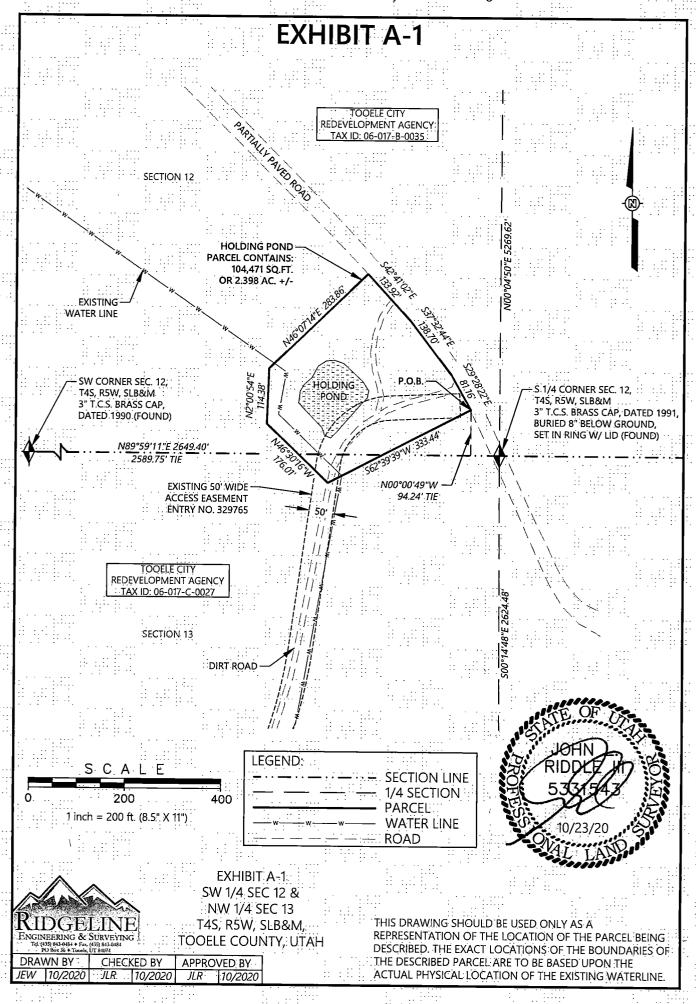
COMMENCING AT THE SOUTHWEST CORNER OF SECTION 12, TOWNSHIP 4 SOUTH, RANGE 5 WEST, SALT LAKE BASE AND MERIDIAN, AND RUNNING THENCE NORTH 89°59'11" EAST ALONG THE SOUTH LINE OF THE SOUTHWEST QUARTER OF SAID SECTION 12, A DISTANCE OF 2,589.75 FEET; THENCE NORTH 00°00'49" WEST, A DISTANCE OF 94.24 FEET TO THE SOUTH LINE OF A PARTIALLY PAVED ROAD AND THE POINT OF BEGINNING, THENCE SOUTH 62°39'39" WEST, A DISTANCE OF 333.44 FEET; THENCE NORTH 46°30'16" WEST, A DISTANCE OF 176.01 FEET; THENCE NORTH 02°00'54" EAST, A DISTANCE OF 114.38 FEET; THENCE NORTH 46°07'14" EAST, A DISTANCE OF 283.86 FEET TO THE SOUTH LINE OF SAID PARTIALLY PAVED ROAD; THENCE ALONG THE SOUTH LINE OF SAID ROAD THE FOLLOWING (3) THREE COURSES: 1) SOUTH 42°41'02" EAST, A DISTANCE OF 133.92 FEET; 2) THENCE SOUTH 37°32'44" EAST, A DISTANCE OF 138.70 FEET, 3) THENCE SOUTH 29°28'22" EAST, A DISTANCE OF 81.16 FEET TO THE POINT OF BEGINNING.

CONTAINS: 104,471 SQUARE FEET OR 2:398 ACRES +/-

ALL AS SHOWN ON EXHIBIT A-1 ATTACHED HERETO AND MADE A PART HEREOF.



Entry: 529686 Page 4 of 8



Entry: 529686 Page 5 of 8

EXHIBIT B


A PARCEL OF LAND BEING 30 FEET WIDE, WITH A HALF WIDTH OF 15 FEET, LOCATED IN THE SOUTHWEST QUARTER OF SECTION 12, AND THE SOUTHEAST QUARTER, NORTHEAST QUARTER, & NORTHWEST QUARTER OF SECTION 11, TOWNSHIP 4 SOUTH, RANGE 5 WEST, SALT LAKE BASE AND MERIDIAN, FOR AN EXISTING WATERLINE; THE INTENDED CENTERLINE OF WHICH IS TO BE ALONG THE EXISTING WATERLINE BEING DESCRIBED AS FOLLOWS:

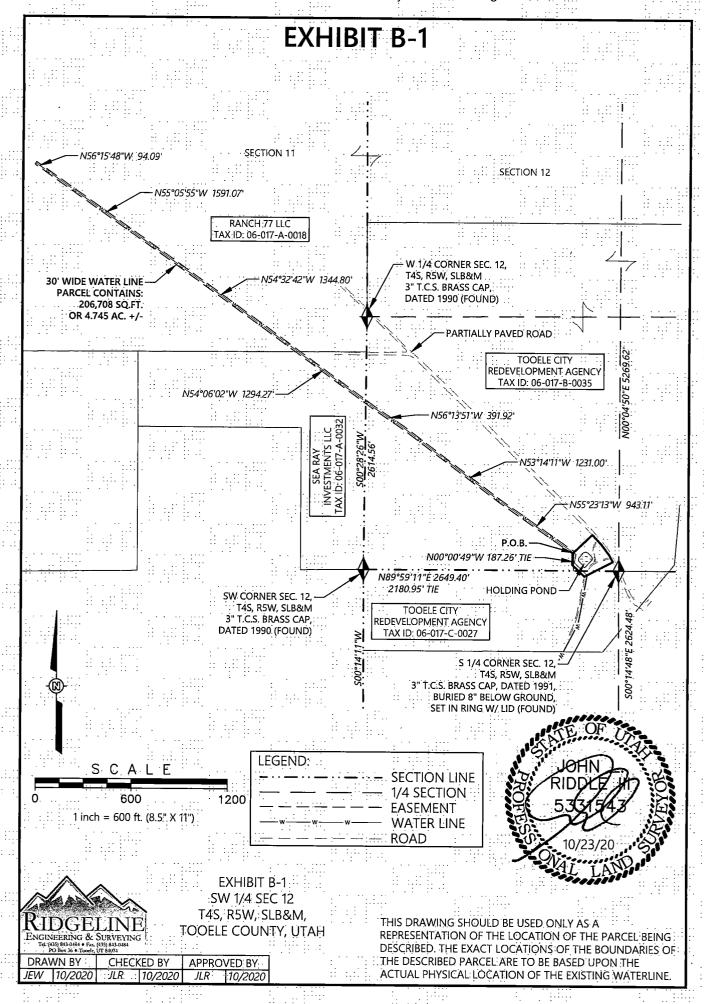
COMMENCING AT THE SOUTHWEST CORNER OF SECTION 12, TOWNSHIP 4 SOUTH, RANGE 5 WEST, SALT LAKE BASE AND MERIDIAN, AND RUNNING THENCE NORTH 89°59'11" EAST ALONG THE SOUTH LINE OF THE SOUTHWEST QUARTER OF SAID SECTION 12, A DISTANCE OF 2,180.95 FEET; THENCE NORTH 00°00'49" WEST, A DISTANCE OF 187.26 TO THE POINT OF BEGINNING, SAID POINT ALSO BEING ON THE NORTHWEST LINE OF A PROPOSED HOLDING POND PARCEL; THENCE NORTH 55°23'13" WEST, A DISTANCE OF 943.11 FEET; THENCE NORTH 53°14'11" WEST, A DISTANCE OF 1,231.00 FEET; THENCE NORTH 56°13'51" WEST, A DISTANCE OF 391.92; THENCE NORTH 54°06'02" WEST, A DISTANCE OF 1,294.27 FEET; THENCE NORTH 54°32'42" WEST, A DISTANCE OF 1,344.80 FEET; THENCE NORTH 55'05'55" WEST, A DISTANCE OF 1,591.07 FEET; THENCE NORTH 56°15'48" WEST, A DISTANCE OF 94.09 FEET TO THE POINT OF TERMINATION.

CONTAINS: 206,708 SQUARE FEET OR 4.745 ACRES +/-

THE EXACT LOCATION OF THE DESCRIBED BOUNDARY IS TO BE BASED UPON THE ACTUAL PHYSICAL LOCATION OF THE EXISTING WATERLINE. PARCEL LINES ARE TO BE SHORTENED OR LENGTHENED TO TERMINATE AT THE GRANTOR'S PROPERTY LINE.

ALL AS SHOWN ON EXHIBIT B-1 ATTACHED HERETO AND MADE A PART HEREOF.





Entry: 529686 Page 7 of 8

EXHIBIT C

A PARCEL OF LAND BEING 30 FEET WIDE, WITH A HALF WIDTH OF 15 FEET, LOCATED IN THE WEST HALF OF SECTION 13, TOWNSHIP 4 SOUTH, RANGE 5 WEST, SALT LAKE BASE AND MERIDIAN, FOR AN EXISTING WATERLINE, THE INTENDED CENTERLINE OF WHICH IS TO BE ALONG THE EXISTING WATERLINE BEING DESCRIBED AS FOLLOWS:

COMMENCING AT THE SOUTHWEST CORNER OF SECTION 12, TOWNSHIP 4 SOUTH, RANGE 5 WEST, SALT LAKE BASE AND MERIDIAN, AND RUNNING THENCE NORTH 89°59'11" EAST ALONG THE SOUTH LINE OF THE SOUTHWEST QUARTER OF SAID SECTION 12, A DISTANCE OF 2,322.65 FEET; THENCE SOUTH 00°00'49" EAST, A DISTANCE OF 43.78 TO THE POINT OF BEGINNING, SAID POINT ALSO BEING ON THE SOUTHEAST LINE OF A PROPOSED HOLDING POND PARCEL; THENCE SOUTH 10°11'48" WEST, A DISTANCE OF 520.62 FEET; THENCE SOUTH 28°00'43" WEST, A DISTANCE OF 1,371.26 FEET; THENCE SOUTH 10°19'15" WEST, A DISTANCE OF 545.24 FEET; THENCE S03°05'49"W, A DISTANCE OF 239.09 FEET; THENCE SOUTH 45°53'30" EAST, A DISTANCE OF 151.97 FEET; THENCE S21°18'29"W, A DISTANCE OF 311.26 FEET; THENCE SOUTH 25°14'11" EAST, A DISTANCE OF 354.51 FEET; THENCE SOUTH 51°00'15" EAST, A DISTANCE OF 193.72 FEET TO AN EXISTING MANHOLE BEING THE WATER SOURCE FOR THIS DESCRIPTION AND THE POINT OF TERMINATION.

CONTAINS: 110,630 SQUARE FEET OR 2:540 ACRES +/-

THE EXACT LOCATION OF THE DESCRIBED BOUNDARY IS TO BE BASED UPON THE ACTUAL PHYSICAL LOCATION OF THE EXISTING WATERLINE. PARCEL LINES ARE TO BE SHORTENED OR LENGTHENED TO TERMINATE AT THE GRANTOR'S PROPERTY LINE.

ALL AS SHOWN ON EXHIBIT C-1 ATTACHED HERETO AND MADE A PART HEREOF.

