WHEN RECORDED, BETURN TO:

Randall M. Larsen Ballard Spahr LLP 201 South Main Street, Suite 800 Salt Fake City, UT 84111

6

C.0⁵

ENTRY NO. 01008673

Co

Y HAN TRUSSELL, SUMMIT COUNTY RECORDER 0.00 BY SUMMIT COUNTY

NOTICE OF ASSESSMENT INTEREST

Notice is hereby given that the Mountain Regional Special Service District, Utah ("District"), claims an interest in the property described on <u>Exhibit 1</u> arising out of the requirements of the Promontory Assessment Area 2014-1 (the "Assessment Area") and the terms and provisions of the Assessment Ordinance adopted by the County Council of Summit County acting as the governing body of the District Tevying an assessment against certain properties in the Assessment Area. For information call Scott Green, Chief Financial Officer at (435) 940-1916

Dated this December 8, 2014.

STATE OF UTAH

: ss.

)

)

60621

COUNTY OF HTAH SUMMIT


On December 9, 2014 personally appeared before me, Christopher Robinson, who duly acknowledged to me that he executed the foregoing instrument on behalf of Mountain Regional Special Service District Utah in his capacity as Chair of the Summit County Council.

My Commission Expires: 03-01-2009

Notary Public

Chair

Residing at: Summet D. Utah



DMWEST #11514729 v1

EXHIBIT A

Stall Cole

ASSESSMENT

Pursuant to the Assessment Ordinance adopted on December 3, 2014, the total assessment against the Assessment Area is \$4,475,000 and the total equivalent residential connections ("ERC") is 950. The Assessment is levied per ERC and against all of the area of the Assessment Area as follows:

	Estimated	A B B B B B B B B B B B B B B B B B B B
Improvements	Assessment	Method of Assessment
All Improvements	\$5,182	Per ERC
A	all a	

The land referred to below is situated in the Counties of Summit and Wasatch, State of Utah $_{\odot}$

PARCEL "A":

nothelloll colé

Beginning at the Southwest corner of Section 36, Township 1 South, Range 4 East, Salt Lake Base and Meridian, Summit County, Utah (basis of bearing being North 00°03'26" West from the said Southwest corner to the West quarter corner of said Section 36, both being found Stone Monuments), and running thence along the West section line of said Section 36, North 00°03'26" West 2664.42 feet to a stone found at the West quarter corner of said Section 36, thence North 00°38'03" West 2697.90 feet to a stone found at the Northwest corner of said Section 36; thence South 89°40'24" West 1316.90 feet to the Southwest corner of the Southeast quarter of the Southeast quarter of Section 26; thence North 00°06'02" West 2661.08 feet to the Northwest corner of the Northeast quarter of the Southeast quarter of said Section 26; thence South 89°40'42" West 1316.04 feet to the Southwest corner of the Northeast quarter of said Section 26; thence North 00°04'55" West 2667.46 feet to a stone found at the North quarter corner of said Section 26, thence North 00°02'27" West 2642.55 feet to the Southwest corner of the Northeast quarter of Section 23; thence North 89°58'47" West 1858.84 feet, more or less, to the Easterly line of the State of Utah, Division of Parks and Recreation Right of Way (formerly the Union Pacific Railroad right-of-way), thence along said right-of-way line the following ten (10) courses: 1)North 17°11'48" West 60.67 feet; thence 2)North 88°45'48' East 52.25 feet; thence 3)North 17°06'43" West 719.18 feet; thence 4)North 19°47'10" West 992.62 feet, more or less, to a point on a non-tangent 950,00 foot radius curve to the left, radius point bears North 07°16'05" West; thence 5)Easterly 153.29 feet along the arc of said curve through a central angle of 09°14'43"; thence 6)North 19°43'58" West 298.63 feet; thence 7)South 70°16'02" West 153.37 feet; thence 8)North 20°21'29" West 444.80 feet; thence 9)South 75°29'27" West 48.91 feet; and thence 10)North 20°05'58" West 344.63 feet; thence leaving said Right of Way line South 89°36'59" East 114.(4) feet to a stone found at the Northwest corner of said Section 23; thence South 89°36'59" East 2672.06 feet along the North line of said Section 23 to a stone found at the

DMWEST #11514729 v1

A-1

01008673 Page 2 of 49 Summit County

LEICIL COTÉ 6.1 North quarter corner of said Section 23; thence North 0023'35" East 1335.49 feet to the Northeast corner of the Southeast quarter of the Southwest quarter of Section 14; thence North 89°42'03", West 1339.30 feet to the Northwest corner of the Southeast quarter of the Southwest quarter of Section 14; thence North 00, 15'11" East 1333.52 feet to the Northwest corner of the Northeast quarter of the Southwest quarter of Section 14, thence North 00°14'50 East 1334.05 feet to the Northwest corner of the Southeast quarter of the Northwest quarter of said Section 14, thence South 89°51'19" East 1345.97 feet to the Northeast corner of the Southeast quarter of the Northwest quarter of said Section 14; thence South 89°47'40" East 1332,03 feet to the Southwest corner of the Northeast quarter of the Northeast quarter of said Section 14; thence North 00°1753" East 1335.93 feet to the Northwest corner of the Northeast quarter of the Northeast quarter of said Section 14; thence North 89°48'16" West 1329.81 feet along the North line of said Section 14 to an existing iron rod at the North quarter corner of said Section 14, then continuing along said North line: North 89°55'31"West 2698.76 feet to a found aluminum cap at the Northwest corner of said Section 14 and the Southwest corner of Section 11; thence North 00°13'55" West 2642.81 feet to a stone found at the West quarter corner of said Section 11; thence North 07°10'37" West 2817.61 feet to a stone found at the Northwest corner of said Section 11 and the Southwest corner of Section 2; thence North 00°48'17" East 4816.75 feet to a stone found at the Northwest corner of Section 2, Township 1 South, Range 4 East, Salt Lake Base and Meridian; thence South 89.3641" East 567.30 feet to a stone found at the Southwest corner of Section 35, Township North, Range 4 East, Salt Lake Base and Meridian; thence North 00°47'21" East 5248.25 feet to a fence corner found at the Northwest corner of said Section 35; thence South 89°57'25" East 5053.95 feet to a stone found at the Northeast corner of said Section 35; thence South 00°24'17" West along the East line of said Section 5268.15 feet to a stone found at the Southeast corner of said Section 35; thence North 88°48'36" East 2528.81 feet to a rebar found at the North quarter corner of Section 1, Township I South, Range 4 East, Salt Lake Base and Meridian; thence South 00°07'57" East 2309.38 feet to the Southwest corner of the Northeast quarter of said Section 1; thence South 89°25'16" East 2682.59 feet to the East quarter corner of said Section A: thence South 00°05'47" East 2676.60 feet along the East line of Section 1, to the Northeast corner of Section 12; thence South 00°05'47" East along the East line of said Section 5353.21 feet to a stone found at the Southeast corner of said Section 12; thence South 00°35'51" East 5311.76 feet to a stone found at the Southeast corner of Section 13; thence South 00°02'26" West 5315:33 feet to a rebar found at the Southeast corner of Section 24; thence North 89°50'58" West 1338.50 feet to the Northwest corner of the Northeast quarter of the Northeast quarter of Section 25; thence South 00°01'14" East 2660.23 feet to the Southwest corner of the Southeast quarter of the Northeast guarter of said Section 25; thence South 00°00'30" East 1343.62 feet to the Southwest corner of the Northeast quarter of the Southeast quarter of Section 25; thence South 89°49'21" East 1336.97 feet to the Southeast corner of the Northeast quarter of the Southeast quarter of said Section 25; thence South 00%0112" West 1321.75 feet to a stone found at the Southeast corner of said Section 25; thence South 00°52'12"East 2688.62 feet to a stone found at the East guarter corner of Section 36; thence South 00°30'19" West 2609.87 feet to a stone found at the Southeast corner of said Section 36; thence North 89°59'51" West 2652.94 feet to a stone found at the South quarter corner of said Section 36; thence North 89°31 22 West 2666.73 feet, more or less, to the point of beginning.

DMWEST #11514729 v1

A-2

01008673 Page 3 of 49 Summit County

- Coté

Excluding that portion lying with in the bounds of I-80

PARCEL "A-1

A parce of land located in Section 7, Township 1 South, Range 5 East, Salt Lake Base and Meridian, and being more particularly described as follows:

College Corre

ACTON

Beginning at the southeast corner of Section 7, Township 1 South, Range 5 East, Salt Lake Base & Meridian, a found 5/8" rebar in a rock pile (accepted as the section corner by B & W Land Surveying certified survey file no. S-2200 on file and of record in the office of the Summit County Recorder), said point being the POINT OF BEGINNING; thence along the south line of said Section 7, S.89°00'11"W., a distance of 5,291.05 feet to the southwest corner of said Section 7, a found aluminum monument set by the Jack Johnson Company, certified survey file no. S-3682 on file and of record in the Office of the Summit County Recorder (basis of bearing being said south line of Section 7); thence along the west line of said section 7, N.00°05'47"W, a distance of 3,298.18 feet to the southerly line of the Rockport Ranches Subdivision "Section B", File no. 139313, on file and of record in the Office of the Summit County Recorder; thence along said south line, N.89°15'32'E, a distance of 5,235.27 feet to the east line of said Section 7; thence leaving the south line of said Rockport Ranches Subdivision and along the said east line of Section 7, S.01°04'01"E., a distance of 3,274.40 feet to the POINT OF BEGINNING.

Containing 397.05 acres, more or less.

LESS AND EXCEPTING FROM PARCELS A AND A-1 THAT PROPERTY CONTAINED WITHIN THE PERIMETER BOUNDARY OF THE FOLLOWING DESCRIBED TWENTY FOUR (24) SUBDIVISIONS (AS THE SAME ARE RECORDED WITH THE SUMMIT COUNTY, UT. RECORDER'S OFFICE):

GOLF CLUB CABINS, PAINTED SKY, WAPITI CANYON AMENDED, PROMONTORY SUNSET RIDGE, WEST HILLS, WEST VIEW, BISON BEUFFS, ASPEN CAMP, PALISADES, THE HOMESTEADS, RANCH CLUB CABINS, PROMONTORY RIDGE PHASE 1, PROMONTORY RIDGE PHASE 2, BUFFALO JUMP, NORTHGATE CANYON, DEER CROSSING AMENDED, THE SUMMIT, SIGNAL HILL, DYE COURSE CABINS AMENDED, TRAPPER'S CABINS, LOOK OUT RIDGE, RANGE HILE, NICKLAUS WEST PHASE PAND PROMONTORY RANCHES.

BUT INCLUDING THE FOLLOWING PLATTED LOTS, ACCORDING TO THE PLATS THEREOF ON FILE WITH THE SUMMIT COUNTY RECORDER:

Tax-II

AC-1

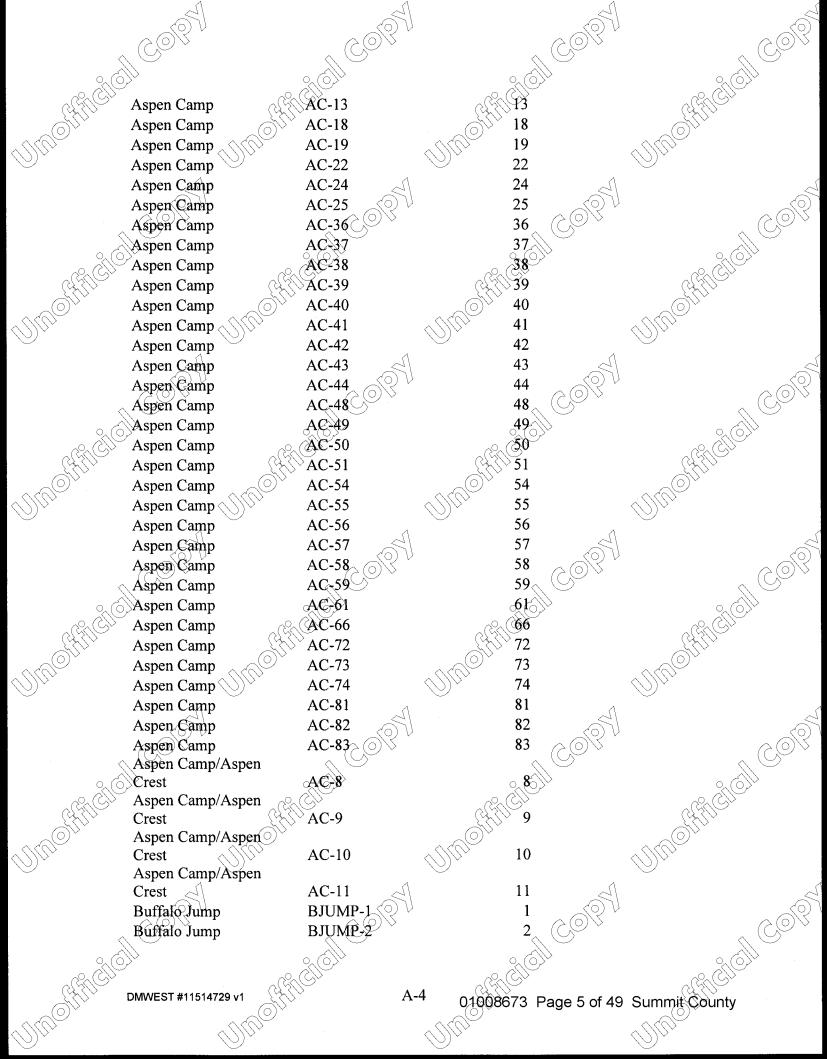
Lot

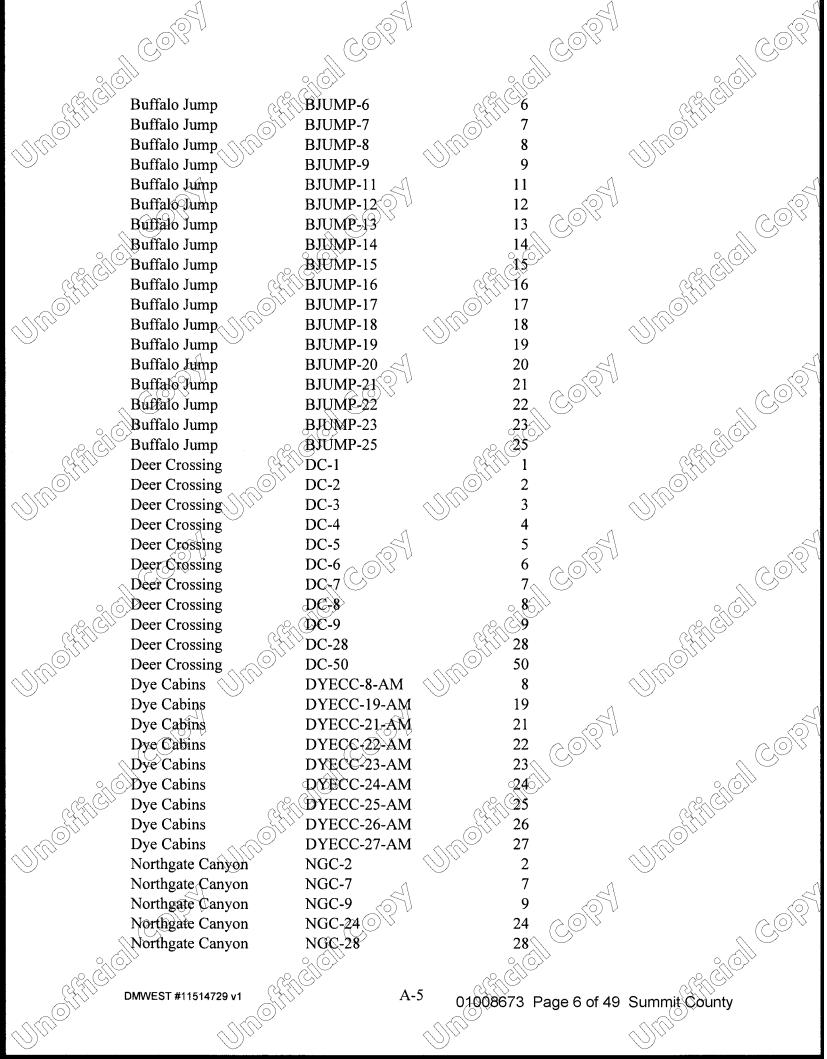
Subdivision Aspen Camp Aspen Camp

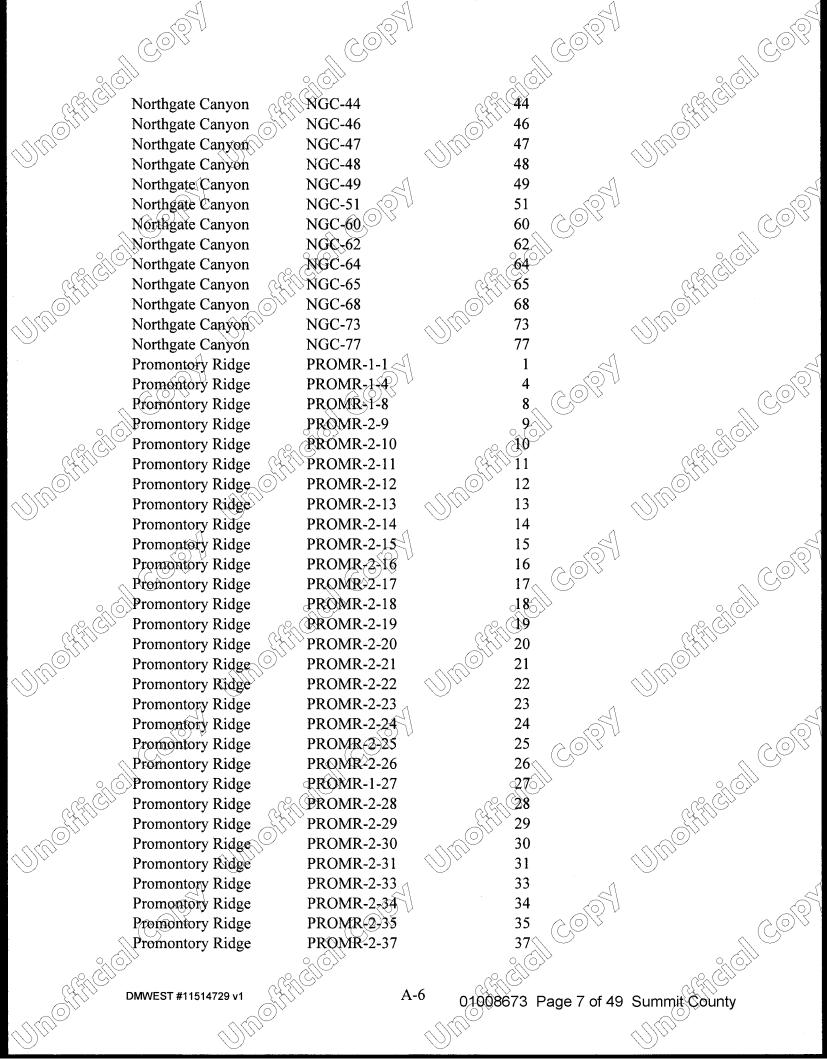
DMWEST #11514729 v1

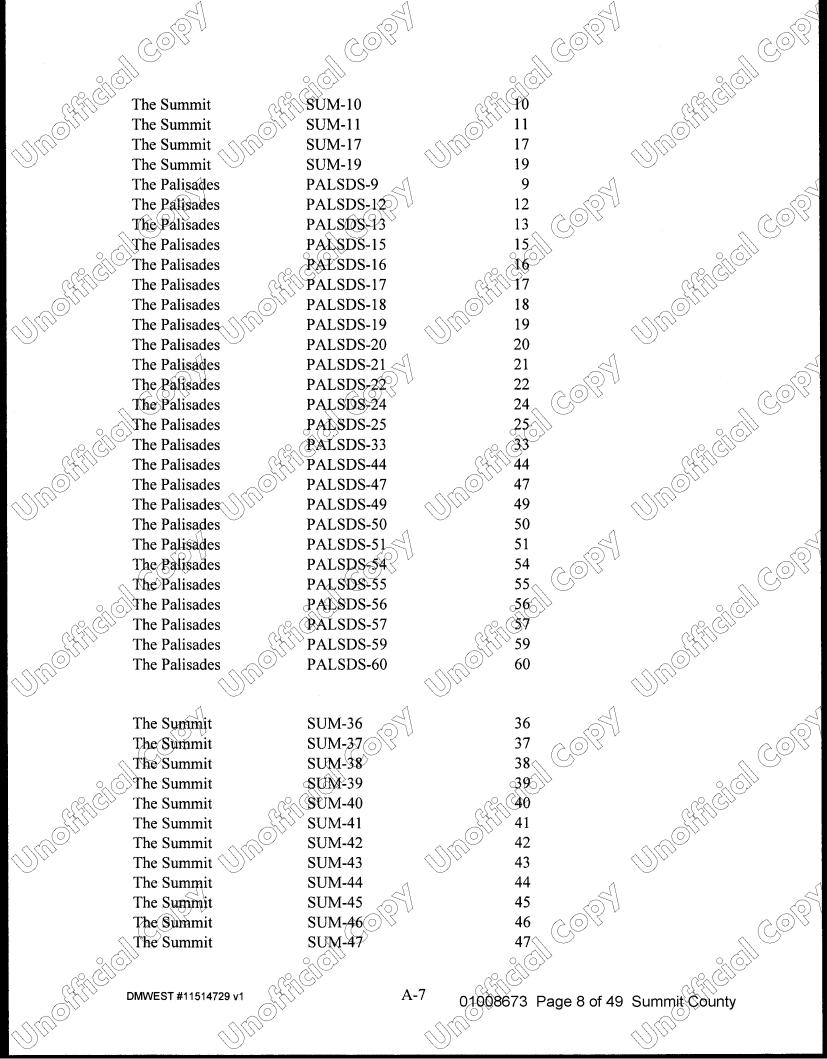
A-3

01008673 Page 4 of 49 Summit County









Lots 1-23, Nicklaus West Phase 1 [TAX Parcel NOS. not yet assigned], according to the official plat thereof on file and of record in the Summit County Recorder's Office

Lots P-10 Promontory Ranches [TASParcel NOS. PRRCH-1 to PRRCH-10], according to the official plat thereof on file and of record in the Summit County Recorder's Office.

ALSO LESS AND EXCEPTING FROM PARCER A ONLY THAT PROPERTY CONTAINED WITHIN THE FOLLOWING LEGAL DESCRIPTIONS WHICH INCLUDE AMENITIES OF THE PROMONTORY CLUB;

RANCH CLUB COMPOUND: DYE COMPLEX PARCEL LEGAL DESCRIPTION

 $\left(O \right)$

ŠUM-48

SUM-49

SUM-50

SUM-51

SUM-52

SUM-53

SUM-54

SUM-55

SUM-56

ŚUM-57

SUM-58

SUM-59

SUM-60

SUM-61

TCS-19

TCS-21 TCS-29

TCS-30

TCS-31

TCS-40

TCS-41

TCS-51

TÇŞ-52/

DMWEST #11514729 v1

10thellell COP

The Summit

The Summit

The Summit The Summit

The Summit

The Summit

The Summit

The Summit

The Summit

The Summit

The Summit

The Summit

The Summit

The Summit

Trappers Cabins **Trappers** Cabins

Trappers Cabins

Trappers Cabins

Trappers Cabins

Trappers Cabins

Trappers Cabins

Trappers Cabins

Trappers Cabins

AND

AND

A-8

01008673 Page 9 of 49 Summit County

Umotileicil

Colling Co

, AL

49

50

51

52

53

54

55⁄

56

58

59

60

61

30

31

40

41

51

LETOIL COR 2101 Beginning at a point on the northerly right of way of Ranch Club Trail (a.k.a. Access Easement No. 2), said point being South 89°11'05" East 385.17 feet and North 1710, 58 feet from the Southwest Corner of Section 12, Township Y South, Range 4 East, Salt Lake Base and Meridian, Summit County, Utah, (Basis of bearing being South 89°11'05" East 5232.98 feet between an iron rod found at the Southwest Corner and a stone found at the Southeast Corner of said Section 12), and running thence North 13°35'38" East 397.77 feet to a nontangent point of curvature of a 75,00 foot radius curve to the left, the center of which bears North 04°20'51" East; thence easterly along the arc of said curve 40.66 feet through a central angle of 31°03'45" to a point of reverse curvature of a 125,00 foot radius curve to the right, the center of which bears South 35°24'36" East; thence easterly along the arc of said curve 62.30 feet through a central angle of 28°33'18"; thence North 30°13'13" East 168.74 feet; thence North 84°25/28¹ East 92.63 feet; thence South 82°17'14" East 123.60 feet; thence South 73°05'12" East 199.68 feet; thence North 46°58'59" East 167.96 feet; thence South 43°01'01" East 206.56 feet; thence South 58°07'46" East 207.20 feet; thence South 89°59'50" East 53.18 feet; thence North 82°47'24" East 69.31; thence South 07°12'36" East 16.24 feet to a non-tangent point of curvature of a 125.00 foot radius curve to the left, the center of which bears North 82°47'24" East, thence southerly along the arc of said curve 57.26 feet through a central angle of 26°14'53"; thence South 33°27'29" East 135.85 feet to a point of eurvature of a 75.00 foot radius curve to the right, the center of which bears South 56°32'31 West; thence southerly along the arc of said curve 21.51 feet through a central angle of 16°25'52"; thence South 17°01'37" East 3.24 feet to a point of curvature of a 25,00 foot radius curve to the right, the center of which bears South 72°58'23" West, thence southwesterly along the arc of said curve 40.59 feet through a central angle of 93°01'01" to the northerly right of way line of said Ranch Club Trail and a point of compound curvature of a 975_{0} foot radius curve to the right, the center of which bears North 14°00'36" West; thence along said northerly right of way line the following seven (R) courses: 1) thence westerly along the arc of said curve 178.80 feet through a central angle of 10°30'25"; 2) thence South 86°29'49" West 173.12 feet to a point of curvature of a 1025.00 foot radius curve to the left, the center of which bears South 03°30'11" East; 3) thence westerly along the arc of said curve 366.71 feet through a central angle of 20°29'55"; 4) thence South 65°59'54" West 196.76 feet to a point of curvature of a 375.00 foot radius curve to the right, the center of which bears North 24°00'06" West; 5) thence westerly along the arc of said curve 364.15 feet through a central angle of 55°38'15"; 6) thence North 58°21'51" West 51.34 feet to a point of curvature of a 275.00 foot radius curve to the left, the center of which bears South icioli cofé 31°38'09" West; 7) thence northwesterly along the arc of said curve 59.59 feet through a central angle of 12°24'53" to the point of beginning.

AL COR

6.1

Containing 592,470 sq. ft. or 13.60 acres, more or less.

EQUESTRIAN CENTER:

Equestrian Parcel Description

Beginning at a point South 00°34'53" East along the Section Line 865.82 feet and East 1325.13 feet from the Northwest Corner of Section 23, Township 1 South, Range 4 East, Salt Lake Base and Meridian (Basis of Bearing being South 00°34'53" East 5337.62 feet between said Northwest Corner and the Southwest Corner of said Section 23); said point being on the arc of a 975.00 foot non-tangent radius curve to the right, the center of which bears South 09°04'00" East; thence easterly along the arc of said curve 101.94 feet through a central angle

DMWEST #11514729 v1

A-9

01008673 Page 10 of 49 Summit County

Elell Colé of 05°59'26";thence South 03°04'34" East 5.00 feet; thence South 73°53'32" East 162.92 feet; thence South 84°50'37" East 88.49 feet; thence North 70°38'35" East 236.16 feet; thence North 03°04'34" West 5.00 feet; thence North 86%55'26" East 257.31 feet; thence South 00°13'02" West 215.30 feet; thence South 09925'13" East 1218.73 feet; thence South 11°05'42" East 342.25 feet; thence North 89°58'47" West 918.35 feet to a point on a 100.00 foot radius curve to the right, the center of which bears North 00°0413" East; thence northwesterly along the arc of said curve 85.65 feet through a central angle of 49°04'35"; thence North 40°54'12" West 263.49 feet to a point on a 100.00 foot radius curve to the right, the center of which bears North 49°05'48" East; thence northwesterly along the arc of said curve 71.45 feet through a central angle of 40°56'06"; thence North 00°01'54" East 785.67 feet to a point on a 50,00 foot radius curve to the right, the center of which bears South 89°58'06" East; thence northerly along the arc of said curve 19.79 feet through a central angle of 22°40/37% thence North 22°42'31" East 343.72 feet to a point on a \$\$0.00 foot radius curve to the left, the center of which bears North 67°17'29" West; thence northerly along the arc of said curve 93.63 feet through a central angle of 35°45'48"; thence North e collection de la coll 13°03'17") West 195.45 feet to the point of beginning.

A COR

Containing 38.76 acres, more or less.

ØUTFITTER'S CABIN:

OUTFITTER'S CABINS BOUNDARY DESCRIPTION

A parcel of land located in the southwest quarter of Section 1, Township 1 South, Range 4 East, Salt Lake Base and Meridian, Summit County, Utah being more particularly described as follows:

Beginning at a point which bears South 89°20'39" East along the south line of said Section 1 2,475.24 feet and North 1,181.45 feet from the Southwest Corner of Section 1, Township 1 South, Range 4 East, Salt Lake Base and Meridian, Summit County, Utah, (Basis of bearing being South 89°20'39" East 5,361.90 feet between the Southwest Corner of said Section F and Southeast Corner of said Section 1, Township 1 South, Range 4 East, Salt Lake Base and Meridian), and running thence South 69°19'48" West 239.22 feet; thence South 85°54'26" West 28.79 feet; thence North 04°05'34" West 93.01 feet to a point of curvature of a 475.00 foot radius curve to the left, the center of which bears South 85°54'26" West; thence norther 167.97 feet along the arc of said curve through a central angle of 20°15'42"; thence North 65°38'44" East 242.28 feet, thence South 64°52'26" East 22092 feet; thence South 22°59'28" East 162.25 feet; thence South 66°10'29" West 95.53 feet; thence North 81°59'00" $\overline{O}^{(n)}$ West 97.44 feet to the Point of Beginning.

Containing 106,655 square feet or 2.45 acres, more or less.

DYE GOLF ACADEMY:

DYE GOLF ACADEMY BOUNDARY DESCRIPTION:

DMWEST #11514729 v1

A-10

01008673 Page 11 of 49 Summit County

C.0

Elell Cole A parcel of land located in the southwest quarter of Section 12, Township 1 South, Range 4 East, Salt Lake Base and Meridian, Summit County, Utah being more particularly described as follows:

A COLÉ

Ć

(2,6

M COLÓ

Beginning at a point which bears South 89°11'05" East along the south line of said Section 12 1,832 87 feet and North 1,608.60 feet from the Southwest Corner of Section 12, Township 1 South, Range 4 East, Salt Lake Base and Meridian, Summit County, Utah, (Basis of bearing being South 89°11'05" East 5,232.98 feet between the Southwest Corner of said Section 12 and Southeast Corner of said Section 1, Township South, Range 4 East, Salt Lake Base and Meridian), and running thence North 07°14'40" West 179.32 feet to a point of curvature of a 1,025.00 foot radius non-tangent curve to the left; the center of which bears North 07°20'44" West, thence easterly 220.05 feet along the arc of said curve through a central angle of 12°18'01" (chord bears North 76°30'15" East 219.63 feet) to a point of curvature of a 25.00 foot radius non-tangent curve to the left; the center of which bears South 19°38'45" East; thence southerly 44.97 feet along the arc of said/curve through a central angle of 103°03'53" (chord bears South 18°49'18" West 39,15) feet) to a point of compound curvature of a 105.00 foot radius curve to the left, the center of which bears North $57^{\circ}17'22''$ East; thence southeasterly 28.60 feet along the arc of said curve through a central angle of 15°36'21"; thence South 48°18'59" East 106.57 feet to a point of curvature of a 71.50 foot radius curve to the right, the center of which bears South 41°41'01" West; thence southerly 150.90 feet along the arc of said curve through a central angle of 120°55'30"; thence South 16°55'39" East 56.22 feet; thence South 87°23'51" West 47.50 feet; thence North 70°24'12" West 232.65 feet to the Point of Beginning. Containing 65,340 square feet or 1.50 acres, more or less.

DYE GOLF COURSE: **PROMONTORY DYE GOLF COURSE GOLF PARCEL 1** Practice Range and Holes 1 through 3 Legal Description

Beginning at the Southwest Corner of Section (12), Township 1 South, Range 4 East, Salt Lake Base and Meridian; thence South 89°11'05" East along section line 1014.58 feet to the True Point of Beginning (Basis of Bearing being South 89°11'05" East 5232.98 feet between the Southwest Corner and the Southeast Corner of said Section 12); and running thence North 36°36°17" East 341.61 feet; thence North 26°33'22" West 1572.79 feet to a point on a 225.00 foot radius non-tangent curve to the right, the center of which bears South 05°12'50" West, said point also being on the southerly line of the Ranch Club Trail access easements thence along said access easement the following three courses: (1) southeasterly along the arc of said curve 103.76 feet through a central angle of 2625'19"; thence (2) South 582151" East 51.34 feet to a point on a 425.00 foot radius curve to the left, the center of which bears North 31°38'09" East; thence (3) southeasterly along the arc of said curve 38.97 feet through a central angle of 18°44'06"; thence South 22°34'42" West 43.59 feet; thence South 29°57'41" East 82.44 feet; thence South 51°12'50" East 127.08 feet; thence South 30°59'00" East 274,73 feet; thence South 25°17'38" East 79.02 feet; thence South 37°16'19" East 66.82 feet: thence South 59°11'02" East 143.08 feet; thence North 85°36'19" East 238.29 feet;

A-11

DMWEST #11514729 v1

01008673 Page 12 of 49 Summit County

JETOIL COP thence North 08°50'15" West 124.53 feet; thence North 1229'18" West 74.32 feet; thence North 15°04'06" West 207.31 feet; thence North 09°46'23" West 175.13 feet; thence North 16°05'05" West 183.76 feet to a point of curvature of a 975.00 foot radius non-tangent curve to the right; the center of which bears South 18943'26" East, said point also being on the southerly line of the Ranch Club Trail access easement; thence easterly along said access easement the following three courses: (1) Easterly along the arc of said curve 259.01 feet through a central angle of 15°13'15"; thence (2) North 86°29'49" East 173.12 feet to a point on a 1025.00 foot radius curve to the left, the center of which bears North 03°30'11" West; 3) Northeasterly along the arc of said curve 68.74 feet through a central angle of 3°50'33" to the Northwest corner of the Dye Golf Academy Parcel; thence along said parcel boundary the following three courses (1) South 07°14'40" East 179.32 feet; thence (2) South 70°24'12" East 232.65 feet; thence (3) North 87°23'51" East 4/550 feet to the west corner of Lot 2 of Range Hill Subdivision; thence along said boundary the following two courses: (1) South 42°02'44" East 75.75 feet; (2) South 83°14'57" East 223.04 feet; thence South 07°04'20" West 190,93 feet; thence South 19°29'33" West 487.49 feet; thence South 56°32'17" West 116.79 feet; thence South 73°25'11" West 498.44 feet; thence South 88°29'39" West 144.56 feet; thence South 03°50'49" East 183.48 feet; thence South 17°19'45" West 218.63 feet; thence South 15°06'55" West 482.66 feet; thence South 18°01 59" West 37.13 feet; thence South 18°02'26" West 169.83 feet; thence South 33°14'30" West 547.53 feet; thence South 20°50'05" East 272.83 feet, thence South 17°07'17" West 245.09 feet; thence South 26°18'52" West 448,43 feet; thence South 10°34'09" West 170.78 feet; thence South 53°40'45" West 573-68 feet; thence South 76°57'39" West 589.38 feet; thence North 78°38'40" West 392.39 feet to a point on a 475 00 foot radius non-tangent curve to the right, the center of which bears South 75°09'53" East, said point also being on the easterly line of the Ranch Club Trail access easement; thence northerly along said access easement the following three courses: (1) Northeasterly along the arc of said curve 106.08 feet through a central angle of 12°47'44"; thence (2) North 27°37'51" East 54.09 feet to a point on a 425.00 foot radius curve to the left, the center of which bears North 62°22'09" West; thence (3) Northeasterly along the arc of said curve 127.26 feet through a central angle of 17°09'22" thence South 52°07'14" East 105.86 feet; thence North 78°21'19" East 505.35 feet; thence North 50°48'31" East 588.76 feet; thence North 37°30'48" East 600.60 feet; thence North 07°44'04" East 204.41 feet; thence North 40°07 51' West 269.12 feet; thence North 33°00'30" East 238.70 feet; thence North 10°22'14" East 431.36 feet; thence North 36°36'17" East 253.10 feet to the point of beginning. Eleil Coré Elloll Cole

Containing \$5.07 Acres more or Less (2,6)

712110

GOLF PARCEL 2 Holes 4 and 5 **Legal Description**

Beginning at the Northeast Corner of Section 14 Township 1 South, Range 4 East, Salt Lake Base and Meridian; thence North 89°48'16" West along section line 1329.81 feet to the True Point of Beginning (Basis of Bearing being North 89°48'16" West 2659.62 feet between the Northeast Corner and the North Quarter Corner of said Section 14); and running thence North 00°17'53" East 14.97 feet to a point on a 150.00 foot radius non-tangent curve to the

A-12 01008673 Page 13 of 49 Summit County

6,0

right, the center of which bears South 31°30'22" West, said point also being the southerly line of the West Hills Trail access easement; thence southeasterly along said access easement the following three courses; (1) southeasterly along the arc of said curve 50.58 feet through a central angle of 19°19'08"; thence (2) South 39°10'30" East 200.84 feet to a point on a 325.00 foot radius curve to the left, the center of which bears North 50°49'30" East; thence (3) southeasterly along the arc of said curve 122.52 feet through a central angle of 21°35'59" to the Northeasterly corner of the West View Subdivision as recorded, thence along said subdivision boundary the following eight courses; (1) South 29 13 31" West 40.71 feet; thence (2) South 09°13'18" East 559.17 feet; thence (3) South 01°01'02" West 205.15 feet; thence (4) South 07°09'52" West 222.45 feet; thence (5) South 12°59'39" West 214.35 feet; thence (6) South 08°26 16" East 208.74 feet; thence (7) South 38°21'58" East 550.68 feet; thence (8) South 80% 40" East 63.52 feet to a point on a 375.00 foot radius non-tangent curve to the right, the center of which bears North 80°51'40" West, said point also being on the Westerly line of the Ranch Club Trail access easement; thence southerly along said access easement the following three courses; (1) southwesterly along the arc of said curve 121.03 (feet through a central angle of 18929/31"; thence (2) South 27°3751" East 54.09 feet to a point on a 525.00 foot radius curve to the left, the center of which Bears South 62°22'09" East; thence (3) southwesterly along the arc of said curve 48.72 feet through a central angle of 5°19'00" to a point on the West View Subdivision boundary as recorded; thence northwesterly along said subdivision boundary the following three courses; (1) North 45°20'31" West 835.18 feet; thence (2) North 20°35'11" West 110.61 feet; thence (3) South 79°29'10" West 154.13 feet to a point on a 175.00 foot radius non-tangent curve to the left, the center of which bears South 79°29'10" West, said point also being on the easterly line of the West View Trail access easement; thence northwesterly along the arc of said curve 101.76 feet through a central angle of 33 9'02"; thence North 46°10'08" East 101.95 feet; thence South 90°00'00" East 189.81 feet, thence North 00°00'00" East 117.88 feet; thence North 00°17'53" East 56.50 feet to the Northeast Corner of the Snyderville Basin Water Reclamation District Promontory Lift Station #1 boundary as recorded; thence along said boundary North 89°42'07" West 40.00 feet; thence North 00°17"53" East 1332.24 feet to the point of beginning.

A COR

6,00

A COR

Containing 14.46 acres more or less.

GOLF PARCEL 3 Holes 6 and 7 Legal Description

Beginning at the Southeast corner of Section 11, Township 1 South, Range 4 East, Salt Lake Base and Meridian; thence North 89°48'16' West along the section line 1017.49 feet to the True Point of Beginning, said point also being on the West Hills Subdivision boundary as recorded (Basis of Bearing being North 89°48'16' West 2659.62 feet between the Southeast Corner and the South Quarter Corner of said Section 11); and running thence along said boundary the following two courses; (1) South 43°41'13" East 80.19 feet; thence (2) South 28°28'29" West 172.05 feet to a point on a 275.00 foot radius non-tangent curve to the right, the center of which bears North 28°28'29? East, said point also being on the northern line of the West Hills Trail Access Easement; thence along said access easement the following three courses; (1) northwesterly along the arc of said curve 107.27 feet through a central angle of

DMWEST #11514729 v²

A-13

01008673 Page 14 of 49 Summit County

31011 COR Encil Colo 22°21'01"; thence (2) North 39°10°30 West 200.84 feet to a point on a 200.00 foot radius curve to the left, the center of which bears South 50°49'30" West; thence (3) northwesterly along the arc of said curve 194.65 feet through a central angle of 55°45'45", to a point on the West Hills Subdivision boundary, as recorded, thence along said boundary the following twelve courses; (1) North 04°56'15" West 77.29 feet; thence (2) North 60°17'44" West 239.13 feet, thence (3) North 29°27'49" West 197.75 feet; thence (4) North 06°32'26" East 207.53) feet; thence (5) North 05°16'57" West 176.59 feet; thence (6) North 16°59'40" West 165,96 feet; thence (7) North 00°14253" West 1135.85 feet; thence (8) North 09°09'24" West 419.24 feet; thence (9) North 18,43'50" West 263.97 feet; thence (10) North 55°17'27" East 111.79 feet; thence (11) North 89°29'17" East 312.04 feet; thence (12) North 57°36'30" East 139.38 feet to a point on a 345.00 foot radius non-tangent curve to the right, the center of which bears South 43901'06" West, said point also being on the westerly line of the West Hills Trail Access Easement; thence southeasterly along the arc of said curve and said easement 104.22 feet through a central angle of 17°18'30" to a point on the West Hills Subdivision boundary; thence along said boundary the following twelve courses; (1) South 65°02'02" West 301.26 feet; thence (2) South 14°32'12" East 147.72 feet; thence (3) South 28°40°34" East 180.22 feet; thence (4) South 02°08'09" West 180.89 feet; thence (5) South 1°10'20" East 201.91 feet; thence (6) South 27°15'52" East 190.58 feet; thence (7) South 11°36'29" West 140.36 feet; thence (8) South 15°29'56" West 365.69 feet; thence (9) South 10°26'29" West 517.95 feet; thence (10) South 34°46 312 East 284.74 feet; thence (10) South 02°44'21" East 218.83 feet; thence (12) South 43°41'13" East 590.43 feet to the point of beginning.

Containg 20.26 acres more or less.

GOLF PARCEL 4 Holes 8-11, 14-18 Legal Description

Beginning at the Northwest Corner of Section 12, Township 1 South, Range 4 East, Salt Lake Base and Meridian, thence along the north line of said section South 89°20'39" East 2430.11 feet to the True Point of Beginning, said point also being a point on the Deer Crossing Subdivision boundary as recorded (Basis of Bearing being South 89°20'39" East 5361.90 feet between the Northwest Corner and the Northeast Corner of said Section 12); and running thence along said boundary the following seventeen courses; (1) South 21°56'06" East 12.01 feet; thence (2) South 55°47'07" East 317.82 feet; thence (3) South 36°1 200" East 185.70 feet; thence (4) South 05°35'25" West 85,98 feet; thence (5) South 25°35'05" West 178.09 feet; thence (6) South 05°34'10" West 124.24 feet; thence (7) South 68°41'11" West 120.73 feet; thence (8) South 20°51'00" West 194.16 feet; thence (9) South 37°33'15" West 198.50 feet; thence (10) South 22°20 04" East 376.33 feet; thence (11) South 05°37'58" East 17.66 feet; thence (12) South 24°23'13" West 653.11 feet; thence (13) South 52°44'45" West 368.62 feet; thence (14) South 52°04'43" West 386,03 feet; thence (15) South 52°02'38" West 294.92 feet; thence (16) South 10°28'26" West 110.82 feet; thence (17) South 43°01'01" East 123.02 feet to a point on the Clubhouse Parcel boundary as recorded; thence along said boundary the following three courses; (1) South 46°58'59" West 167.96 feet; thence (2) North 73°05'12" West 199.68 feet; thence (3) North 82°17'14" West 86.32 feet; thence North 31°40'17" West 325)75 feet; thence North

DMWEST #11514729 v

A-14

01008673 Page 15 of 49 Summit County

nother color Kall Cole Coll Cole 03°15'42" West 18.26 feet; thence North 31°40'17" West 391.45 feet; thence North 40°28'11" West 141.64 feet; thence North 40°31'42" West 218.73 feet; thence North 20°32'40" West 177.82 feet; thence South 45°38'06" West 183.97 feet; thence South 13°47'19" West 554.10 feet; thence South 48°14'11" East 480.27 feet; thence South 36°29'19", East 193.80 feet; thence South 47°52'16" East 62.86 feet; thence North 47°00'12" East 40,03 feet; thence South 48°14'11" East 59.75 feet a point on a 125.00 foot radius nontangent curve to the right, the center of which bears North 61°11/177 East; thence easterly along the arc of said curve 84.76 feet through a central angle of 38°50'56"; thence South 48°14'11" East 38.44 feet to a point on the Clubhouse Parcel boundary as recorded; thence along said boundary the following one course; (1) South (13°35'38" West 318.74 feet to a point on a 275.00 foot radius non-tangent curve to the left, the center of which bears South 19°13'16" West, said point also being on the northern line of the Ranch Club Trail Access Easement; thence westerly along the arc of said curve and said access easement 228.30 feet through a central angle of 47°33'56"; North 00°19'02" West 48.67 feet; thence North 36°50'45" West 367.82 feet; thence North 50°58'38" West 90.31 feet; thence North 39°59'48" West 254.05 feet; thence North 77°12'39" West 109,47 feet; thence North 50%5838" West 65.36 feet; thence North 14°53'34" West 381,25 feet; thence North 33°53'18" West 59.06 feet; thence South 57°16'51" West 130.13 feet; thence South 84°39'25" West 33.06 feet, thence South 79°17'29" West 133.93 feet; thence North 78°11'28" West 192,74 feet; thence North 66°31'33" West 60.17 feet; thence North 45°30'02" West 82.94 feet to a point on the West Hills Subdivision boundary as recorded; thence along said boundary the following three courses; (1) North 28°07'07" West 130.68 feet; thence (2) North 81°38'51" West 185.46 feet; thence (3) South 65°02'02" West 112.73 feet to a point on a 395.00 foot radius non-tangent curve to the left, the center of which bears South 60°55'25" West, said point also being on the easterly line of the West Hills Trail access easement; thence northwesterly along the arc of said curve and said access easement 110.48 feet through a central angle of 16°01'30" to a point on the West Hills Subdivision Boundary; thence North 57°36'30" East along said boundary 638.18 feet; thence North 14°43'46" East 1554.47 feet; thence North 10°57'22" West 206.02 feet; thence North 11°21'56" West 152,26 feet; thence North 10°37'27" West 152.64 feet; thence North 04°56'37" East 139.84 feet; thence North 10°01 10" East 139.65 feet; thence North 04°12'02" West 395.03 feet; thence North 34 01'44" West 143.06 feet; thence North 26°21'52" West 51.20 feet; thence North 32°00'39" West 95.36 feet; thence North 29°12'24" West 64.07 feet; thence North 15°31'39" West 19.12 feet; thence North 07°37'10" West 22.81 feet; thence North 08°00'49" East 717.91 feet; thence North 58°02') ?" East 534.36 feet; thence North 31°57'43" West 76.51 feet thence North 81°42'57" East 154.61 feet; thence North 29°39'03" East 113.56 feet; thence South 89°48'30" East 28.53 feet; thence North 58 (02) 17" East 40.44 feet; thence South 78°31'24" East along the Wapiti Canyon, Phase & Subdivision boundary 254.06 feet, thence continuing along said boundary the following four courses; (1) South 73°24,15, East 363.23 feet; thence (2) South 17°56'01" West 51.95 feet; thence (3) South 34°46'40" East 729.35 feet; thence (4) South 65°08'23" East \$9.28 feet to a point on the Wapiti Canyon Road access easement; thence along said access easement the following two courses; (1) South 24°51'37," West 97.13 feet to a point on a 190.00 foot radius curve to the right, the center of which bears North 65°08'23" West; thence (2) southwesterly along the arc of said curve 164.01 feet through a central angle of 49°27'27" to a point on the Wapiti Canyon, Phase LSubdivision boundary as

DMWEST #11514729 v1

A-15 01008673 Page 16 of 49 Summit County

ATICICII COLO recorded; thence along said boundary the following three courses; (1) North 15°40'56" West 190.00 feet; thence (2) North 42°25'51" West 123.14 feet; thence (3) North 45°25'01" West 374.21 feet; thence North 58°45'01" West 385.68 feet, thence South 67°36'59" West 291.14 feet; thence South 58°28'53" West 310.24 feet; thence South 39°36'30" West 283.25 feet; thence South 02°40'57" East 410.53 feet; thence South 28°20'00" East 233.82 feet; thence South 00%51'10" West 375.46 feet; thence South 06°04'22" East 17.77 feet; thence South 01%1937 West 258.92 feet; thence South 73°24'23" West 87.96 feet; thence South 20°23'36" East 753.86 feet; thence South 20°06'52" East 10742 feet; thence South 10°16'34" East 797.23 feet; thence South 00°02'01" East 161.04 feet; thence South 67°38'02" East 220.48 feet, thence South 47°51'58" East 215.74 feet; thence South 77°01'40" East 118.08 feet; thence South 28°46'51" East 172.59 feet; thence South 77°23'21" East 103.30 feet; thence South 40°16'45" East 355.62 feet; thence South 45°01'19" East 109.63 feet; thence South 81 18 11" East 297.85 feet; thence North 58°31'54" East 49.21 feet; thence North 49°45'55" East 286.42 feet; thence North 43°59'11" East 299.55 feet; thence North 21°43'31" East 104.40 feet; thence North 28°21'55" East 446.69 (feet; thence North 01°02'58" East 470.63 feet; thence North 18°44'26" East 401.46 feet; thence North 28°32'38" East 196.63 feet; thence North 12°38'43" East 122.76 feet; thence North 46°34'58" West 242.80 feet; thence North 06°20'03" West 26.39 feet; thence North 70°17'44" West 50.95 feet to a point on a 974.90 foot radius curve to the right, the center of which bears South 70°17'43 East, said point also being on the southerly line of the Wapiti Canyon Road access easement; thence along said access easement the following two courses; (1) northeasterly along the arc of said curve 59.93 feet through a central angle of 3°31'21" to a point on a 275.00 foot radius compound curve to the right, the center of which bears South 66°46'25 East; thence (2) northeasterly along the arc of said curve 212.27 feet Ciall Coff through a central angle of 44°13'35 to a point on the Deer Crossing Subdivision boundary; thence along said boundary South 21 56 06" East 48.13 feet to the point of beginning. Contains 111.64 acres, more or less.

À COR

- Colo

GOLF PARCEL 5 Holes 12 and 13 Legal Description

Beginning at the Northwest Corner of Section 12, Township 1 South, Range 4 East, Salt Lake Base and Meridian; thence along the northern line of said section South 89°20'39" East 1847.89 feet to the True Point of Beginning, said point also being a point on the Wapiti Canyon, Phase I Subdivision boundary as recorded (Basis of Bearing being South 89°20'39" East 5361.90 feet between the Northwest Corner and the Northeast Corner of said Section 12); and running thence along said boundary the following two courses; (1) South 29°37'07" East 106.31 feet, thence (2) South 67°19'42" East 298.73 feet to a point on a 1025.00 foot radius non-tangent curve to the left, the center of which bears South 73°53'09" East, said point also being on the Wapiti Canyon Road Access Easement; thence southwesterly along the arc of said curve and said access easement 109.00 feet through a central angle of 6°05'35' thence North 79°58'46' West 217.68 feet; thence North 69°34'40" West 78.82 feet; thence North 69°34'40" West 134.13 feet; thence North 21°33'27" East 87.51 feet;

A-16

01008673 Page 17 of 49 Summit County

9702 Holls thence North 59°10'36? West 54.29 feet; thence North 68°53'37" West 62.08 feet; thence North 68°53'37" West 126.11 feet; thence North 35°49'09" West 75.51 feet; thence North 58°19'38" West 188,89 feet; thence North 62°22'42. West 82.98 feet; thence North 18°22'54" West 144.28 feet; thence North 11°06'37" West 140.16 feet; thence North 14°56'24" East 77.48 feet; thence North 00%18'52" East 51.15 feet; thence North 06°28'37" West 80.90 feet to a point on the Wapiti Canyon, Phase I Subdivision boundary; thence along said boundary the following six calls; (1) North 03°09'24" East 120,43 feet; thence (2) North 72°23'33" East 48.06 feet; thence (3) South 84°25'47" East 91.46 feet; thence (4) North 24°18'04" East 190.45 feet; thence (5) North 11°56'33" West (30.46 feet; thence (6) North 41°44'25" West 149.93 feet to a point on a 240.00 foot radius non-tangent curve to the left, the center of which bears North 41°44'25" West, said point also being on the Wapiti Canyon Road access easement, thence northeasterly along the arc of said curve and said access) easement 98.02 feet through a central angle of 23 23 58" to a point on the Wapiti Canyon, Phase I Subdivision boundary; thence along said boundary the following eight courses; (1) South 63°15'39" East 386.20 feet; thence (2) South 15°06'43" West 244.08 feet; thence (3) South @727'44" West 93.88 feet; thence (4) South 02°18'37" West 158,29 feet; thence (5) South 18°52'49" West 202.81 feet; thence (6) South 32°22'22" East 195.99 feet; thence (7) South 40°33'37" East 206.51 feet; thence (8) South 29°37'07" East 189.76 feet to the point of beginning.

A CLOTP

CLO^R

Containing 11.77 acres more or less.

DYE MAINTÉNANCE COMPOUND:

DYE MAINTENANCE COMPOUND BOUNDARY DESCRIPTION

A parcel of land located in the northeast quarter of Section 14, Township 1 South, Range 4 East, Salt Lake Base and Meridian, Summit County, Utah being more particularly described as follows:

Beginning at a point which bears North 89°48'16" West along the north line of said Section 14 1,329.81 feet and South 00°17'53" West along the west line of said boundary of Promontory 1,335.93 feet from the Northeast Corner of Section 14, Township 1 South, Range 4 East, Salt Lake Base and Meridian, Summit County, Utah, (Basis) of bearing being North 89948'16" West 2,659.62 feet between the Northeast Corner of said) Section 14 and the North Quarter Corner of said Section 14, Township 1 South, Range 4 East, Salt Lake Base and Meridian), and running thence South 00°17'53" West 34.33 feet to a point of curvature of a 40.00 foot radius non-tangenfourve to the right; the center of which bears South 24°20'15 West; thence southeasterly 27.32 feet along the arc of said curve through a central angle of 39°07'33" (chord bears South 46°05'58" East 26.79 feet), thence South 89°42'07" East 20.60 feet; thence South 12.88 feet; thence West 189.81 feet; thence South 46°10'08" West 101.95 feet to a point of curvature of a 175.00 foot radius non-tangent curve to the left; the center of which bears South 46°10'08" West; thence westerly 286.92 feet along the arc of said curve through a central angle of 93°56'20" (chord bears South 89°11'58" West 255.85 feet); thence South 42913'48" West 72.94 feet; thence North 47°46'12" West 193-41 feet; thence North

DMWEST #11514729 v1

A-17

01008673 Page 18 of 49 Summit County

Stall Cole 83°23'58" West 253.25 feet; thence North 00°12'20 East 143.29 feet; thence South 89°47'40" East 922.75 feet to the Point of Beginning. Containing 185,353 square feet or 4.26 acres, more or less.

CO

MOUNTAIN GARDEN POND AND PARK:

MOUNTAIN GARDEN BOUNDARY DESCRIPTION:

A parcel of land located in the northeast quarter of Section 12 Township 1 South, Range 4 East, Salt Lake Base and Meridian, Summit County, Utah being more particularly described as follows:

Beginning at a point which bears South 89°20'39" East along the north line of said Section 12 3,129.60 feet and South 570.92 feet from the Northwest Corner of Section 12, Yownship 1 South, Range 4 East, Salt Lake Base and Meridian, Summit County, Utab, Basis of bearing being South 89°20'39" East 5,361.90 feet between the Northwest Corner of said Section 12 and Northeast Corner of said Section 2, Township 1 South, Range 2/East, Salt Lake Base and Meridian), and running thence South 87°11'12" East 147.04 feet to a point of curvature of a 25.00 foot radius curve to the right, the center of which bears South 02°48'48" West: thence southeasterly 39.27 feet along the arc of said curve through a central angle of 90°00'00"; thence South 02°48'48" West 227.64 feet to a point of curvature of a 425,00 foot radius curve to the teft, the center of which bears South 87°11'12" East; thence southeasterly 413.06 feet along the arc of said curve through a central angle of 55°41'12"; thence South 52°52'23" East 117.83 feet to a point of curvature of a 225.00 foot radius curve to the right, the center of which bears South 37°07'37" West; thence southeasterly 146,58 feet along the arc of said curve through a central angle of 37°19'31"; thence South 75°32'52" East 482.23 feet to a point of curvature of a 450.00 foot radius curve to the right, the center of which bears South 74°27'08" West; thence southwesterly 661.71 feet along the arc of said curve through a central angle of 84%15'04"; thence South 68°42'12. West 30.29 feet; thence North 21°17'48" West 276.06 feet; thence South 60°20'09" West 371.36 feet; thence South 48°17'46" West 379 48 feet; thence North 21°17 48" West 155.19 feet; thence North 68°42'12" East 137.96 feet; thence North 61°41'15" East 198.81 feet; thence North 36°19'02" East 85.82 feet; thence North 35°25'09" East 17.54 feet; thence North 27°59'31" East 166.34 feet, thence North 09°50'38" East 172.28 feet; thence North 08°20'25" West 429.06 feet; thence North 85°50'32" West 388,27) feet; thence North 04°09'28" (East 323.53 feet to a point of curvature of a 475.00 foot radius curve to the right, the center of which bears South 85°50'32" East; thence northerly 283.32 feet along the arc of said curve through a central angle of 34°10'29"; thence North 38°19'57" East 193.52 feet to a point of curvature of a 125.00 foot radius curve to the right, the center of which bears South 51°40'03" East; thence northeasterly 118.86 feet along the arc of said curve through a central angle of 54°28'51" to the Point of Beginning.

Containing 940,364 square feet or 21.59 acres, more or less.

NICKLAUS CLUB COMPOUND:

NICKLAUS CLUB COMPOUND BOUNDARY DESCRIPTION

DMWEST #11514729 v

A-18

01008673 Page 19 of 49 Summit County

A parcel of land located in the northeast quarter of Section 24, Township 1 South, Range 4 East, Salt Lake Base and Meridian, Summit County, Utah being more particularly described as follows:

3000

31011 COTO

Beginning at a point which bears South 00,02'26" West along the east line of said Section 24 1,274,39 feet and West 1,829.83 feet from the Northeast Corner of Section 24, Township 1 South, Range 4 East, Salt Lake Base and Meridian, Summit County, Utah, (Basis of bearing) being South 00°02'26" West 5,315.33 feet between the Northeast Corner of said Section 24 and Southeast Corner of said Section 24, Township 1 South, Range 4 East, Salt Lake Base and Meridian), and running thence South 4°14'08" West 35.01 feet to a point of a curvature of a 625.00 foot radius curve to the left, the center of which bears South 85°45'52" East; thence southerly 287.69 feet along the arc of said curve through a central angle of $26^{\circ}22'26''$ to a point of a reverse curvature of a 475.00 foot radius to the right, the center of which bears South 67°\$1'42" West; thence southerly 296.84 feet along the arc of said curve through a central angle of 35°48'18"; thence North 76°20'00" West 65.98 feet; thence North 62°09'57" West 189.55 feet; thence North 83 04 04" West 125.88 feet; thence South 72°00'42" West 99.83 feet; thence North 33°37 59" West 128.21 feet; thence North 45°11'42" West 252.90 feet to a point of a 260.00 foot radius non-tangent curve to the left; thence northeasterly 175.61 feet along the arc of said curve through a central angle of 38°41'54" (chord bears North 63°09'14" East \$72.29 feet); thence North 43°48'17" East 187.32 feet to a point of a curvature of a 200,00 foot radius to the right, the center of which bears South $46^{\circ}14^{\circ}43^{\circ}$ East; thence northeasterly 176.04 feet along the arc of said curve through a central angle of 50°25'51"; thence South 85°45'52" East 173.62 feet to a point of a curvature of a 25.00 foot radius curve to the right, the center of which bears South 4°14'08" West; thence southeasterly 31011 CC 39.27 feet along the arc of said curve through a central angle of 90°00'00" to the Point of Beginning.

Containing 281,523 square feet or 6.46 acres, more or less

NICKLAUS GOLF COURSE:

Elall Cole

NICKLAUS GOLF COURSE PARCEL 1 DESCRIPTION:

A parcel of land located in Sections 12, 13 and 24, Township 1 South, Range 4 East, Salt Lake Base and Meridian, Summit County, Utah being more particularly described as follows: Begiming at a point which bears North 89°11'05" West along the north line of said Section 13-386.04 feet and South 924.97 feet from the Northeast Corner of Section 13, Township 1 South, Range 4 East, Salt Lake Base and Meridian, Summit County, Utah, (Basis of bearing) being North 89°11'05" West 5,232.98 feet between the Northeast Corner of said Section (13) and Northwest Corner of said Section 13, Township 1 South, Range 4 East, Salt Lake Base and Meridian), and running thence South 87°1996" West 214.91 feet; thence South 38°28'11" West 192.70 feet; thence South 02°08'24" East 156.12 feet; thence South 48°08'22" East 49.95 feet to a point of curvature of a 195.00 foot radius non-tangent curve to the left; the center of which bears South 48°08'22" East; thence southerly 218.60 feet along the arc of said curve through a central angle of 64°13'49" (chord bears South 09°44'44" West 207,33 feet); thence South 67°37'49" West 111.03 feet; thence South 13°16'06" West 292.10

DMWEST #11514729 v1

A-19

01008673 Page 20 of 49 Summit County

feet; thence South 37,03,45" West 82.22 feet; thence South 64°36'14" West 95.19 feet; thence South 37°55'59" West 261.93 feet; thence South 70°21'16" West 351.28 feet; thence South 11°57'16" West 555.88 feet; thence South 79°32'38" East 305.31 feet; thence South 05°16'49" West 174.23 feet; thence South 76°23'52" West 322.39 feet; thence South 43°12'17" West 433.07 feet; thence South 17°40'24" West 489.67 feet; thence South 14°09'16" East 268.37 feet; thence South 09°25'53" West 506.94 feet; thence South 22°0723" West 664.56 feet; thence South 22°58'09" East 395.89 feet; thence South 06°10'16" West 718.57 feet; thence South 37°31'47" East 174.65 feet; thence North 74°52'22" East 167.58 feet; thence North 86°42'30" East 253.58 feet to a point of curvature of a 200.00 foot radius non-tangent curve to the right, the center of which bears South 80°25'42" West; thence southerly 48.20 feet along the arc of said curve through a central angle of 13°48'26" (Chord bears South 02°40'05" East 48.08 feet); thence South 04914'08" West 40.19 feet to a point of curvature of a 25.00 foot radius non-tangent curve to the right; the center of which bears North 85°45'51" West; thence southwesterly 39.27 feet along the arc of said curve through a central angle of 89°59'59" (chord bears South 49°14'08" West 35.36 feet); thence North 85°45'52" West 173.62 feet to a point of curvature of a 250.00 foot radius curve to the left, the center of which bears South 04°14/08 West; thence westerly 220.05 feet along the arc of said curve through a central angle of 50°25'51"; thence South 43°48'17" West 187.32 feet to a point of curvature of a 210,00 foot radius curve to the right. the center of which bears North 46°11'43" West; thence westerly 242.14 feet along the arc of said curve through a central angle of 66°03'52"; thence North 70°07'52" West 46,99 feet; thence North 28°14'35" East 53.51 feet; thence North 61°45'25" West 55.53 feet; thence North 53°05'25")East 47.33 feet; thence North 18°45'40" East 285.25 feet, thence North 06°41'46" West 76.73 feet; thence North 34°54'59" West 114.23 feet; thence North 00°15'28 West 63.16 feet; thence North 21°31'35" East 191.54 feet; thence North 17°48'45" West 657.33 feet; thence North 01°26'25" West 442.15 feet; thence North 17°18'23" East 47613 feet; thence North 53°58'38" East 183.24 feet; thence North 19°59'33" East 77.34 feet; thence North 04°28'54" West 54.15 feet; thence North 32°53'14" West 130.35 feet; thence North 13°34'53" West 50.18 feet; thence North 37854'30" East 133.30 feet; thence North 18°52'21" West 83,51 feet; thence North 02°52 \$7" East 121.81 feet; thence North 08°10'38" East 187.69) feet; thence North 16°01'34" East 120.21 feet; thence North 27844'31" East 446.22 feet, thence North 65°38'12" East 90.71 feet; thence North 23°46'24" East 316.35 feet; thence North 10°30'59" East 393.19 feet; thence North 16°53'04" East 306.88 feet; thence North 61°45'53" West 438.69 feet; thence South 35°32'32" West 357.80 feet; thence North 44°19'43" West 31.34 feet to a point of curvature of a 15.00 foot radius nontangent curve to the right; the center of which bears North 45°4078® East; thence northerly 22.97 feet along the arc of said curve through a central angle of 87°44'50" (chord bears North 00°27'17" West 20.79 feet) to a point of reverse curvature of a 950.00 foot radius curve to the left, the center of which bears North 46°34'52" West; thence northeasterly 177.89 feet along the arc of said curve through a central angle of 10°43'43"; thence North 32°41'25" East 341.03 feet; thence South 57°18'35" East 167.20 feet, thence North 32°50'33" East 502.14 feet; thence North 66°59'20" West 296.68 feet to a point of curvature of a 1.350.00 foot radius non-tangent curve to the right; the center of which bears South 72°18'06" East; thence northerly 125.18 feet along the arc of said curve through a central angle of $05^{\circ}18'46''$ (chord bears_North 20°21'17" East 125.13 feet; thence South 66°59'20" East 440.62 feet; thence North 41°02'15" East 328.53 feet; thence North 06°11'58" East 289.79 feet; thence North

N COR

DMWEST #11514729 v1

A-20

01008673 Page 21 of 49 Summit County

SICIL COR 30°54'16" East 132.76 feet, thence North 50°52'52" East \$\$2.77 feet; thence North 60°00'47" East 290.42 feet; thence North 17°13'44" East 264.48 feet; thence North 36°18'50" East 417.53 feet; thence South 85°55'56" East 157.20 feet; thence South 00°05'47" East 464.20 feet; thence South 00°35'51" East 443.13 feet; thence South 61°24'03" West 83.63 feet to a point of curvature of a 525.00 foot radius curve to the left, the center of which bears South 28°35'57" East; thence southwesterly 332.02 feet along the arc of said curve through a central angle of 36°14'05"; thence South 25°09'58" West 219.48 feet to the Point of Beginning. , 16.jl

Containing 3,707,534 square feet or 85.11 acres, more or less.

NICKLAUS GOLF COURSE PARCEL 2 DESCRIPTION:

A parcel of land located in Sections 13 and 24, Township 1 South, Range 4 East, Salt Lake Base and Meridian, Summit County, Utah being more particularly described as follows:

Beginning at a point which bears South 00°35'51" East along the east line of said Section 13 512.88 feet and West 24.19 feet from the Northeast Corner of Section 93. Township 1 South. Range 4 East, Salt Lake Base and Meridian, Summit County, Utah, (Basis of bearing being North 89°11'05" West 5,232,98 feet between the Northeast Corner of said Section 13 and Northwest Corner of said Section 13, Township 1 South, Range 4 East, Salt Lake Base and Meridian), and running thence thence South 12°39'96" West 668.71 feet; thence South 15°17'17" East 20236 feet; thence South 70°07'54" East 76.89 feet; thence South 12'25'33" East 91.26 feet; thence South 02°54'57" West 427.60 feet; thence South 30°47'59" West 256.05 feet; thence South 10°56'55" West 377.52 feet; thence South 03°27'15" East 146.42 feet; thence South 22°32'43" West 177.96 feet; thence South 00°23'56 East 330.68 feet; thence South 17°03'46" East 168.73 feet, thence South 15°19'15" West 302.98 feet; thence South 35°11'54" West 234.41 feet, thence South 50°03'58" West 183.42 feet; thence South 20°55'09" West 177.22 feet; thence South 32°39'43" West 277.00 feet; thence South 53°51'40" East 67.15 feet; thence South 05°31'03" East 205 1 feet; thence South 11°23'44" West 229.82 feet; thence South 22°00'02" West 208.87 feet; thence South 48°06'40" West 204.99 feet; thence South 13°20'36" West 103.53 feet; thence South 51°30'57" West 104.09 feet; thence South 76°41'01" West 102.14 feet; thence South 20°10'04" West 325.78 feet; thence South 02°43'12" West 723.28 feet; thence South 21°29'30" West 142.34 feet; thence South 43°56'12" West 184.45 feet to a point of curvature of a 225.00 foot radius non-tangent curve to the left; the center of which bears South 44°03'11" West; thence northwesterly 156.36) feet along the arc of said curve through a central angle of 39°49'04" (chord bears North 65°51'21" West 153.24 feet to a point of reverse curvature of a 24.09 foot radius curve to the right, the center of which bears North 04°14'07' East; thence northwesterly 37.84 feet along the arc of said curve through a central angle of 90°00'00"; thence North 04°14'08" East 41.11 feet to a point of curvature of a 250,00 foot radius curve to the left, the center of which bears North 85°45'52" West; thence northerly 208.76 feet along the arc of said curve through a central angle of 47°50'39"; thence North 46°23'29" East 128.12 feet; thence North 06°59'54" West 221.44 feet; thence North 07°21'42" East 381.02 feet; thence North 21804'24" East 719.55 feet; thence North 15°50'59" East 764.20 feet; thence North 20°38'46" East 424.53 feet; thence North 18°56'52" East 649.21 feet; thence North 11°27'34" East 276.56 feet; thence North 28°50'12" East 274.38 feet; thence North 12°26'19" West

DMWEST #11514729 v

A-21

01008673 Page 22 of 49 Summit County

STOLL COR 21011 6010 280.35 feet; thence North 22°10'34" East 140.07 feet; thence North 44°08'49" East 26167 feet; thence North 19°20'06" East 205.68 feet; thence North 50°02'47" West 126.48 feet to a point of curvature of a 150.00 foot radius non-tangent curve to the left; the center of which bears North 50%02/47" West; thence northerly 188/84 feet along the arc of said curve through a central angle of 72°07'51" (chord bears North 03°53'18" East 176.61 feet); thence North 57°49'22" East 171.42 feet; thence North 09°36'55" West 109.70 feet; thence North 20°23'59" East 84.11 feet; thence North 46°08'21" West 190.45 feet to a point of curvature of a 325.00 foot radius non-tangent curve to the left; the center of which bears North 46°08'21" West; thence northeasterly 106.04 feet along the arc of said curve through a central angle of 18°41'41" (chord bears North 34°30'48" East 105.57 feet); thence North 25°09'58" East 399.34 feet to a point of curvature of a 475.00 foot radius curve to the right, the center of which bears South 64950'02" East; thence northeasterly 300.40 feet along the arc of said curve through a central angle of 36°14'05"; thence North 61°24'03" East 29,64 feet to the Point of Beginning.

AL COLÉ

Containing 2,523,807 square feet or 57.94 acres, more or less.

NICKLAUS GOLF COURSE PARCEL 3 DESCRIPTION:

A parcel of land located in the east half of Section 24, Township 1 South, Range 4 East, Saft Lake Base and Meridian, Summit County, Utah being more particularly described as follows:

Beginning at a point which bears North 89°33'14" West along the north line of said Section 24 1,708.95 feet and South 1,278.33 feet from the Northeast Corner of Section 24, Township 1 South, Range 4 East, Salt Lake Base and Meridian, Summit County, Utah, (Basis of bearing being North 89°33'14" West 5,306.90 feet between the Northeast Corner of said Section 24 and Northwest Corner of said Section 24, Township 1 South, Range 4 East, Salt Lake Base and Meridian), and running thence South 20°28'04" West 155.76 feet; thence South 15°26'22" East 344.16 feet; thence South 74°11'13" East 91.76 feet; thence South 58°27'24" East 91.94 feet; thence South 01°44'20" West 260.56 feet; thence South 12°52'57 West 201.77 feet; thence South 13°26'35" West 252.87 feet; thence South 22°16'55" West 597.81 feet; thence South 05°21'50" East 219.06 feet, thence South 17°08'53" West 82.90 feet; thence South 03°58'39" East 301.93 feet; thence South 45°36'01" East 238.16 feet; thence South 04°09'54" East 247.28 feet; thence South 47°17'50" West 40.47 feet to a point of curvature of a 525.00 foot radius curve to the left, the center of which bears South 42°42'10")East; thence southwesterly 22,03 feet along the arc of said curve through a central angle of 02°24'16"; thence North 45°06'26" West 41.77 feet; thence North 69°33'41" West 202.84 feet; thence North 35°01'37" West 220.23 feet; thence North 16°48'08" West 423.39 peet; thence North 02°39'48" East 307.09 feet; thence North 17°26'08" East 126.88 feet, thence North 04°57'45" West 127.21 feet; thence North 45°58'46" East 164.47 feet; thence North 18°21'41" East 198.00 feet; thence North 26°45'09" East 138.84 feet; thence North 18°15'50" East 162.0 Preet; thence North 24°02'26" East 179.78 feet; thence North 40°28'02" East 255.58 feet, thence North 05°02'49" West 103.56 feet; thence North 02°15'43" East 147.25 feet; thence North 87°54'30" West 93.47 feet to a point of curvature of a 525.00 foot radius non-tangent curve to the left; the center of which bears North 87°54'30" West; thence norther 1222.02 feet along the arc of said curve through a central angle of 24°13'48" (chord bears North 10°01'24" West 220.37 feet) to a point of reverse curvature of a 575.00 foot

DMWEST #11514729 v²

01008673 Page 23 of 49 Summit County

A-22

radius curve to the right, the center of which bears North 67°51'42" East; thence northerly 264.68 feet along the arc of said curve through a central angle of 26°22'26"; thence North 04°14'08" East 35.00 feet to a point of curvature of a 25.20 foot radius non-tangent curve to the right; the center of which bears South 85°18'57" East; thence northeasterly 39.34 feet along the arc of said curve through a central angle of 89°27'08" (chord bears North 49°24'37" East 35,47 feet) to a point of compound curvature of a 158.15 foot radius curve to the right, the center of which bears South 04°08'N" West; thence easterly 46.30 feet along the arc of said curve through a central angle of 16°46'31" to the Point of Beginning. Containing 644,095 square feet or 14.79 acres, more or less.

NICKLAUS GOLF COURSE PARCEL 4 DESCRIPTION:

101 COP

A parcel of land located in the east half of Section 24 and the east half of Section 25, Township 1 South, Range 4 East, Salt Lake Base and Meridian, Summit County, Utah being more particularly described as follows:

Beginning at a point which bears North 89°50'58" West along the south line of said Section 24 1,415.31 feet and South 60.\$7 feet from the Southeast Corner of Section 24, Township 1 South, Range 4 East, Salt Lake Base and Meridian, Summit County, Utah, (Basis of bearing being North 89°50'58" West 2,676.99 feet between the Southeast Corner of said Section 24 and South Quarter Corner of said Section 24, Township 1 South, Range 4 East, Salt Cake Base and Meridian), and running thence South 00%54'35" East 143.20 feet; thence South 41°47'53" West 156.70 feet; thence South (09)39'41" West 454.16 feet; thence South 17°21'39" East 529.13 feet; thence South 69°26'41" West 127.75 feet; thence South 22°32'22" West 208.57 feet; thence South 67°14'21" East 155.96 feet; thence South 23°35'24" West 328.75 feet; thence South 12°49'01" East 65.13 feet; thence South 06°02'24" West 132.12 feet; thence South 33°28'56" West 93.83 feet; thence South 03°29'10" West 97.05 feet; thence South 23°54'06" West 361.03 feet; thence South 04°57'12" West 207.51 feet; thence South 76°38'50" West 228.00 feet; thence North 76°43'22" West 183.78 feet to a point of curvature of a 27\$,00 foot radius non-tangent curve to the left; the center of which bears South 63°28'44" West; thence northwesterly 26.96 feet along the arc of said curve through a central angle of 05°37'05" (chord bears North 29°19'48" West 26.95 feet) to a point of reverse curvature of a 575.00 foot radius curve to the right, the center of which bears North 57°51'39" East; thence northwesterly 78.85 feet along the arc of said curve through a central angle of 07°51'26"; thence North 55%04'03" East 122.14 feet; thence North 23°45'51" East (976:37 feet; thence North 20°49)13" East 422.47 feet; thence North 30°45'15" West 360.60 feet; thence North 08°44'47" West 194.88 feet; thence North 02°44'06" East 166.11 teet; thence North 09°03'06" East 165.57 feet; thence North 20°39'54" East 220.50 feet; thence North 09°33'30" East 188.05 feet; thence North 21931'45" East 181.48 feet; thence North 09°11'49" West 693.66 feet; thence North 19°02'34" East 155.68 feet; thence North 30°37'23" East 99,41 feet; thence North 52°23'37" West 61.06 feet to a point of curvature of a 475.00 foot radius non-tangent curve to the right; the center of which bears South 52°23'37" East; thence northeasterly 80.34 feet along the arc of said curve through a central angle of 09°41'26" (chord bears North 42°27'06" East 80.24 feet); thence South 68°16'53" East 22P,06 feet; thence South 16°53 (47) West 494.80 feet; thence South 28°55'00" East 86.71 feet; thence South 15°50'08" East 517.11 feet to the Point of Beginning.

DMWEST #11514729 v1

A-23

01008673 Page 24 of 49 Summit County

Containing 998,595 square feet or 22.92 acres, more or less

NOTHEIGH COLÉ NICKLAUS GOLF COURSE PARCEL 5 DESCRIPTION:

A parcel of land located in Sections 24 and 25, Township 1 South, Range A East, Salt Lake Base and Meridian, Summit County, Utak being more particularly described as follows:

iell cole

10HARCHCLO

Beginning at a point which bears North 89°33'14" West along the north line of said Section 24 2,469.53 feet and South 1,528.03 from the Northeast Corner of Section 24, Township 1 South, Range 4 East, Salt Lake Base and Meridian, Summit County, Utah, (Basis of bearing) being North 89°33'14" West 5,306.90 feet between the Northeast Corner of said Section 24 and Northwest Corner of said Section 24, Township D South, Range 4 East, Salt Lake Base and Meridian), and running thence South 45°11'42" East 252.90 feet; thence South 33°37'59" East 128.21 feet, thence South 29°25'02" West 209.61 feet; thence South 20°33'27" West 141.88 feet, thence South 09°30'13" West 200.50 feet; thence South 12°44\10" West 100.82 feet; thence South 00°08'24" East 16975 feet; thence South 33°43'39" West 74.96 feet; thence South 28°35'17" West 142,61 Feet; thence South 02°43'30" West 159.19 feet; thence South 41°20'18" West 115.24 feet, thence South 03°14'23" East 238.13 feet; thence South 08°06'05" West 268.18 feet; thence South 27°28'37" West 144.97 feet; thence South 40°37'53" West 292.30 feet; thence South 79°23'50 West 83.94 feet; thence South 20°31'04" West 329.27 feet; thence South 557.18 feet; thence South 36°00'29" East 502.17 feet; thence North 89911'15" East 430.26 feet; thence South 07°36'00" West 873 92 feet; thence South 26°59'23" West 635.22 feet; thence South 26°38'07" East 413.35 feet; thence South 18°53'47" East 341.55 feet; thence South 09°41'52" East 368.45 feet; thence South 06°27'41" East 212.57 feet to a point of curvature of a 625.00 foot radius curve to the left, the center of which bears North 83°32'12" East; thence southerly 216.73 feet along the arc of said curve through a central angle of 19°52'06"; thence South 63°40'13" West 70.18 feet; thence North 85°26'25" West 126.13 feet; thence North 00°29'06" East 472.27 feet; thence South 82°20'33" West 135,23 feet; thence North 24°01'54" West 134.03 feet; thence North 34°16'24" West 96.48 feet, thence North 11°29'10" West 95.03 feet; thence North 28°14'42" West 204.48 feet; thence North 39°32'22" West 118.82 feet; thence North 02°53'05" West 87.60 feet; thence North 31°01'00" West 101.24 feet; thence North 00°22'24" West 274.02 feet; thence North 42°52'00" East 182.28 feet; thence North 06°29'52" East 620.79 feet; thence North 20°38'26" East 129.15 feet; thence North 35°22'19" East 179.28 feet; thence North 02°34'46" West 272.93 feet; thence North 47°21'29" West 104.00 feet; thence North 75%3947th West 139.82 feet; thence South 76°58'11" West 90.54 feet; thence North 61°12'21" West 91.35 feet; thence North 35°55'37" West 92.28 feet; thence North 01°53'06" West 175.28 feet; thence North 44°08'35" West 163.09 feet; thence North 24°22'16" West 128.72 feet; thence North 09.04'32" West 80.50 feet; thence North 18°18'06" West 208.65 feet; thence North 01 \$848" East 124.46 feet; thence North 05°36'22" West 186.65 feet; thence North 25°01/(8) East 158.94 feet; thence North 32°43'26" East 190.18 feet; thence North 13°49'47" East 107.76 feet; thence North 84°58'50" East 112.38 feet; thence North 13°35'32" East 255.72 feet; thence North 30°40'22" East 101.92 feet; thence North 05°00'46" West 100,74 feet; thence North 47°27'38." West 163.46 feet; thence North 05°29'22" West 168.24 (feet, thence North 71°34'44" West 106.86 feet; thence South 72940'20" West 72.51 feet; thence North 65°28'57" West 80.85 feet; thence North 27°09'42" East 39.08 feet to a

DMWEST #11514729 v1

A-24

01008673 Page 25 of 49 Summit County

and Colé point of curvature of a 275.00 foot radius curve to the left, the center of which bears North 62°50'18" West; thence northerly 170.90 feet along the arc of said curve through a central angle of 35°36'23" thence North 08°26'41" West 53.13 feet to a point of curvature of a 200.00 foot radius curve to the right, the center of which bears North 81°33'19" East; thence northerly 166.01 feet along the arc of said, curve through a central angle of 47°33'35" to a point of reverse curvature of a 425.00 foot radius curve to the left, the center of which bears North 30 53'06" West; thence northeasterly 150.74 feet along the arc of said curve through a central angle of 20°19'18"; thence North 18°47'36" East 97.52 feet to a point of curvature of a 375.00 foot radius curve to the left, the center of which bears North 71°12'24" West; thence northerly 166.56 feet along the arc of said curve through a central angle of 25°26'53"; thence North 06°39'17" West 12.58 feet to a point of curvature of a 225.00 foot radius curve to the right, the center of which bears North 83°20'43" East, thence northerly 105.17 feet along the arc of said curve through a central angle of 26°46'50"; thence North 20°07'33" East 258.06 feet to a point of curvature of a 400.00 foot radius curve to the left, the center of which bears North 69°52'27" West; thence northerly 160.70 feet along the arc of said curve through a central angle of 23°01'08" to a point of reverse curvature of a 325.00 foot radius curve to the right the center of which bears North \$7°06'25" East; thence norther \$160.90 feet along the arc of said curve through a central angle of 28°21'54"; thence North 25°28'18" East 64.72 feet to a point of curvature of a 600.00 foot radius curve to the left, the center of which bears North 64°31'42" West; thence northerly 81.41 feet along the arc of said curve through a central angle of 07°4626" to a point of reverse curvature of a 15.00 foot radius curve to the right, the center of which bears South 72°18'08" East, thence northeasterly 22.59 feet along the arc of said curve through a central angle of 86916'15"; thence South 76°01'53") East 16.22 feet to a point of curvature of a 175.00 foot radius curve to the right, the center of which bears South 13°58'07" West; thence southeasterly 148.71 feet along the arc of said curve through a central angle of 48°41'15", thence South 27°20'38" East 66,20 feet to a point of curvature of a 235.00 foot radius curve to the left, the center of which bears North 62°39'22" East; thence southeasterly 175,49 feet along the arc of said curve through a central angle of 42°47'14"; thence South 70°0752" East 53.83 feet to a point of curvature of a 260.00 foot radius curve to the left, the center of which bears North 19°52'08" East; thence easterly 124.18 feet along the arc of said curve through a central angle of 27°21'57" to the Point of Beginning.

A COR

Containing 2,705,527 square feet or 62.11 acres, more or less.

AND ALSO INCLUDING THE FOLLOWING DESCRIBED PARCELS)

(O)PARCEL "B":

Beginning at a point on the Westerly right-of-way line of Brown's Canyon Road (formerly State Highway No. 1963, said point being North 2936 44 feet and East 679.56 feet from the Southwest corner of Section 31, Township 1 South, Range 5 East, Salt Lake Base and Meridian; and running thence South 80°53'14" West 123.66 feet; thence South 73°23'48" West 588.27 feet to a point on the Westerly line of said Section 31; thence North 00°20'14" West along said West line 125.00 feet; thence North 73°23'48" East 561.11 feet; thence North 80%53'14" East 146.58 feet to a point on a 1465.69 foot radius curve to the left, said point also being on the Westerly right-of-way line of said Brown's Canyon Road (radius

A-25

DMWEST #11514729 v1

01008673 Page 26 of 49 Summit County

2101 COT point bears South 89°35'42" East 1465.69 feet, of which the central angle is 04°43'45' thence Southerly along the arc of said curve and the Westerly right-of-way line of said Brown's Canyon Road 120.98 feet to the point of beginning.

0,5)

CYOK?

PARCEL "C":

Legal Description for 100 foot Road Parcel:

Beginning at a point which is North 00°03'36" East 1321.45 feet along the Westerly line of Section 30 from the Southwest corner of Section 30, Township South, Range 5 East, thence continuing along said Westerly line of said Section 30, 50.00 feet to the true point of beginning of a 100.00 foot road parcel, measured 50.00 feet either side at right angles to the following described centerline:

From the true point of beginning thence Easterly along a line 50.00 feet Northerly of and parallel to the Northerly line of the Southwest one-quarter of the Southwest one-quarter of said Section 30, 990 feet, more or less, to the Westerly right-of-way of Brown's Canyon Road (formerly State Highway No. 196) with both the Northerly and Southerly right-of-way as required to intersect said Westerly right of way of said Brown's Canyon Road, said point also being the terminus of said 100.00 foot road parcel.

ALSO: Beginning at a point which is North 00°03'36" East 321.45 feet along the Easterly line of Section 25 from the Southeast corner of Section 25, Township 1 South, Range 4 East, thence continuing along said Easterly line of said Section 25, 50.00 feet to the true point of beginning of a 100.00 foot road parcel measured \$0.00 feet either side at right angles to the following described centerline.

From the said true point of beginning thence Southwesterly along an arc of a 350.00 foot radius curve concave to the Southeast through a central angle of 90°, more or less, to the North line of the Southeast one-quarter of the Southeast one-quarter of said Section 25, said point being the terminus of said centerline.

Together with:

A non-exclusive right of way and easement to make incidental use of such portions of a portion of 500 feet of property adjacent to the North of the aforementioned Parcel "C" as may be reasonably necessary in connection with the construction, maintenance, repair or replacement of any roadway improvements located thereon.

As granted by a Real Property Purchase Agreement recorded December 5, 1991 as Entry No. 350974 in Book 636 at Page 497 and re-recorded December 91, 1991 as Entry No. 351244 in Book 637 at Page 329, Summit County Recorder's Office.

PARCEL "D":

A 100 foot wide parcel of land located in Section 22, Township 1 South Range 4 East, Salt Lake Base and Meridian, Summit County, State of Utah, described as follows:

A-26

01008673 Page 27 of 49 Summit County

MORTHCLOR ACTON COP ACTON COP Beginning at the Northwest corner of Section 22, Township 1 South, Range 4 East, Saft Lake Base and Meridian Summit County, State of Utah, thence South 89°43'02" East along the North section line of said Section 22, 2650.98 feet to the North quarter corner of said Section 22; thence South 89°43'02" East along said North section line 336.69 feet; thence South 488.51 feet to the North corner of Lot 10, Silver Creek Commerce Center Plat "C" Amended, as recorded in the Office of the Summit County Recorder, thence South along the Easterly boundary of said Silver Creek Commerce Center 45.55 feet; thence South 30°00'00" East along said boundary line 600.00 feet; thence South 34°55'43" East along said boundary line 298.08 feet to the true point of beginning. Said point being on a 470.00 foot radius curve to the right (center bears South 00°00'15" East 470.00 feet of which the central angle is 08°00'15"); thence Southeasterly along the arc of said curve 65.66 feet; thence South 82°00'00" East 187.49 feet to a point on a 370.00 foot radius curve to the left (center bears North 08°00'00" East 370.00 feet of which the central angle is 33°00'00"); thence Northeasterly along the arc of said curve 213.10 feet; thence North 65°00'00" East 509.42 feet to appoint on an 800.00 foot radius curve to the right (center bears South 25°00'00" East 800.00 of which the central angle is 25°00'00"); thence Northeasterly along the arc of said curve 349.07 feet; thence East \$94.78 feet, more or less, to a point on the East section line of Section 22, Township 1 South Range 4 East, Salt Lake Base and Meridian, Summit County, State of Utah; thence South 89°41'46" East 83.41 feet to the Westerly line of the State of Utah, Division of Parks and Recreation Right of Wax (formerly the Union Pacific Railroad right-of-way); thence South 19°43'58" East along said Westerly line 106.24 feet thence North 89°47'05" West 118.26 feet to said East section line; thence West 595.03 feet, more or less, to a point on a 700.00 foot radius curve to the left (center bears South 700.00 feet to which the central angle is 25°00'00"); thence Southwesterly along the arc of said curve 305.43 feet; thence South 65°00'00" West 509.42 feet to a point on a 470.00 foot radius curve to the right (center bears North 25°00'00" West 470.00 feet of which the central angle is 33°00'00"); thence Northwesterly along the arc of said curve 270.70 feet; thence North 82°00'00" West 165.03 feet to a point on the Easterly boundary line of said Silver Creek Commerce Center, thence North 34°55'43" West along said Easterly boundary line 130,17 feet to the point of beginning.

Basis of bearing for this description is South 89°43'02" East along the North line of Section 22, Township 1 South, Range 4 East, Salt Lake Base and Meridian, Summit County, State of Utah, as shown on the plat of Silver Creek Commerce Center Plat "C", Amended, as recorded in the Office of the Summit County Recorder.

PARCEL"D-1":

That certain parcel labeled 70.0 foot Access Easement (Future Dedication) as set forth on the recorded plat of Silver Creek Commerce Center, Plat C. Amended, according to the official plat thereof, recorded August 15, 1991 as Entry No. 345364, in the Official Records in the office of the Summit County Recorder, as an exclusive perpetual easement and right of way of general passage over and across the following real property in Summit County, Utah for the purposes of providing ingress and egress to and from the real property as an easement appurtement to Grantee's Lands, said parcel being more particularly described as follows: Beginning at the Southwest corner of lot 7, Plat "C", Amended, Silver Creek Commerce

DMWEST #11514729 v1

A-27

01008673 Page 28 of 49 Summit County

eloll Ce

C.O.C.

310112019 Center, which point is South 89°43'02" East along the section line 243.71 feet and South 1468.80 feet from the North quarter corner of Section 22, Township 1 South, Range 4 East, Salt Lake Base and Meridian; thence East 126.12 feet to a curve to the left concave Northerly having a radius of 175.00 feet; thence Northeasterly 91.63 feet around the periphery of said curve (chord = North 75°00'00" East 90.59); thence North 60°00'00" East 141.90 feet to a curve to the right concave Southerly having a radius of 455.00 feet; thence Northeasterly 248.87) feet around the periphery of said curve (local chord = North 75,40'11" East 245.78 feet to the Easterly line of said subdivision); thence South 35°00'00" East along said subdivision line 91.51 feet; thence North 82°00'00" West 9.64 feet to a curve to the left concave Southerly having a radius of 385.00 feet; thence Southwesterly 255.34 feet around the periphery of said curve (chord = South 79°00'00" West 250.69 feet); thence South 60°00'00" West 141.90 feet to a curve to the right concave Northerly having a radius of 245.00 feet; thence Westerly 128.28 feet around the periphery of said curve (chord = South 75°00'00" West 126.82 feet); thence West 125.37 feet to the Easterly line of Silver Creek Drive; thence Northwesterly 70.03 feet along said street line around the periphery of a curve to the left concave Westerly having a radius of 773.56 feet (local chord)= North 00°36'67" West 70.00 feet) to the point of beginning.

- Coff

As created by an Easement Deed recorded January 27, 1993 as Entry No. in Book 706 at page 515, Summit County Recorder's Office.

PARCEL "D-2"

A perpetual easement for the purposes of constructing, maintaining, repairing, replacing, using and enjoying a one hundred (100) foot wide roadway and underground utility corridor over and across the following:

Beginning at a point that is South 00°13'37" West along the section line 140.71 feet and South 19°43'58" East along the State Parks right-of way 900.45 feet from the Northwest Corner of Section 23, Township 1 South, Range 4 East, Salt Lake Base and Meridian, and running thence South 19°43'58" East 102.14 feet to a point on a 1050 foot radius curve to the right (radius bears North 08°33'57" West); thence Westerly along the arc of said curve a distance of 156.98 feet through a central angle of 08°33'57"; thence West 52.18 feet; thence North 19943'58" West 106.24 feet; thence East 88.05 feet to the point of curvature of a 950 foot radius curve to the left (radius bears North); thence along the arc of said curve a distance of 122.25 feet through a central angle of 07°22'22" to the point of beginning. As granted by an Easement Deed Recorded December 7, 1993 as Entry No. 393125 in Book

771 at page 437, Summit County Recorder's Office.

AND ALSO INCLUDING THE FOLLOWING PARCELS [TAX SERIAL NOS. RR-B-2; RR-A-23, 24, 25, 27, 28; SS-69-B-12; SS-69-B-9; SS-69-B-1; SS-70-2; SS-70-3; SS-70-4]

Lot 2, Rockport Ranches Section B, according to the official plat thereof on file and of record in the Summit County Recorder's Office

DMWEST #11514729 v*

A-28

01008673 Page 29 of 49 Summit County

2001 COK Lots, 23, 24, 25, 27, and 28, Rockport Ranches Section As according to the official plat thereof on file and of record in the Summit County Recorder's Office.

M COLE

Lots 1-10 Promontory Ranches, according to the official plat thereof on file and of record in the Summit County Recorder's Office.

The Northwest 1/4 of the Northwest 1/4 of Section 36, Township 1, North, Range 4 East, Salt Lake Base and Meridian.

Lot 1, more particularly described as follows:

Beginning at a point that is the Northwest corner of Section 18, Township 1 South, Range 5 East, Salt Lake Base and Meridian, Summit County, Utah (said Northwest corner bearing) North 01°06'56" West from Southwest corner and being the basis of bearing for this description). Thence South 01°06'56" East along the West section line of said Section 18,1324588 feet; thence South 67° East 1883.550 feet; thence North 18926'06" East 77.465 East 97.465 feet; thence North 39°14/15" East 387.331 feet; thence North 55°03'16" East 167.174 feet; thence North 39 West 2051.635 feet to a point on the North section line of said section 18 (not surveyed), thence South 89°46'46" West along said North line 875.00 feet to the point of beginning, together with and subject of a 50 foot right of way designed as right of way "J".

LESS AND EXCEPTING FROM LOT 1 ONLY THAT PROPERTY CONTAINED WITHIN THE NICKLAUS COURSE MAINTAINANCE COMPOUND EASEMENT, DESCRIBED AS FOLLOWS: NICKLAUS MAINTENANCE FACILITY BOUNDARY DESCRIPTION:

This easement parcel is contained within Parcel SS-69-B-12 A parcel of land located in the northwest quarter of Section 18, Township 1 South, Range S East, Salt Lake Base and Meridian, Summit County, Utah being more particularly described as follows:

Beginning at a point which bears North 89°00'11" East along the North line of said Section 18 460.97 feet from the Northwest Corner of Section 18, Township 1 South, Range 5 East, Salt Lake Base and Meridian, Summit County, Utah, (Basis of bearing being North 89°00'11" East 5,291.05 feet between the Northwest Corner of said Section 18 and Northeast Corner of said Section 18, Township 1 South, Range 5 East, Salt Lake Base and Meridian), and running thence North 8900011" East 398.65 feet; thence South 28°37'05" West 467.44 feet; thence South 66°14'45' West 424.36 feet to a point of curvature of a 160.00 foot radius non-tangent curve to the left; the center of which bears South 88°00'54" West; thence northwesterly 209,95 feet along the arc of said curve through a central angle of 75°10'56" (chord bears North 39°34'33" West 195.21 feet) to a point of reverse curvature of a 15.00 foot radius curve to the right, the center of which bears North 12°49'59" East; thence northwesterly 22.50 feet along the arc of said curve through a central angle of 85°55'52" to a point of compound curvature of a 100,00 foot radius curve to the right, the center of which bears South 81°14'09" East; thence northeasterly 67.75 feet along the arc of said curve

DMWEST #11514729 v*

A-29

01008673 Page 30 of 49 Summit County

310JU through a central angle of 38°48'56"; thence North 47°34 46" East 120.04 feet to a point of curvature of a 1,225,00 foot radius curve to the left, the center of which bears North 42°25'14" West; thence northeasterly 285.81 feet along the arc of said curve through a central angle of 13°22'05"; thence North 34°12'42) East 70.86 feet to the Point of Beginning. Containing 225,354 square feet or 5.17 acres, more or less.

I COL

C.O.

Lot 2, more particularly described as follows:

Beginning at a point on the West Section line of Section 18 Township 1 South, Range 5 East, Salt Lake Base Meridian, Summit County, Utah, said point of beginning begins South 01°06'56" East along said West line 1324.588 feet from the Northwest Corner of said Section 18, (said Northwest Corner bearing North 01°06'56' West from the Southwest Corner and being the basis of bearing for this description); thenee South 01°06'56" East along said West Line 1345.502 feet; thence South 85° East 1394.405 feet; thence North 03°35'49" East 492.895 feet; thence North 18°26'06" East 270.386 feet; thence North 67° West 1883.550 feet, to the point of beginning, together with and subject to a 50 foot Right-Of-Way designed as Right-Of-Way "J". LIMITED to surface rights only.

Lot 3 more particularly described as follows:

Beginning at a point that is on the West section line of Section 18, Township 1 South, Range 5 East of the Salt Lake Base and Meridian, said point of beginning South 01°06'56' East along said West line 2670.090 feet from the Northwest corner of said Section 18, (said Northwest corner bearing North 01°06'56" West from the Southwest corner and being the basis of bearing for this description), thence South 01°06'56" East along said West line 1137.137 feet; thence South 84° East 1448.175 feet; thence North 06°38'14" East 992.725 feet; thence North 03°55'49" East 163.649 feet; thence North 85° West 1594.405 feet to the point of Beginning, together with and subject to a 50 foot right of way designated as right of way "J". LIMITED to surface rights only.

Real property located in Section 19, Township 1 South Range 5 East, Salt Lake Base and Meridian, more particularly described as follows:

Lot 6, more particularly described as follows:

Beginning at a point on the West Section line of Section 19, Township 1 South, Range 5 East, of the Salt Lake Base and Meridian, said point of beginning being South 0°33'57" West along said West line 1316.095 feet from the Northwest corner of said Section 19 (said Northwest corner bearing North 0°33'57" East from the Southwest corner and being the basis of bearing for this description). Thence South 0°33'57" West along said West line 1357.304 feet; thence East 1267,560 feet; thence North 2°52'55 East 1335.861 feet; thence North 89° West 1321.526 feet to the point of beginning. Together with and subject to a 50 foot right-ofway designated as Right-of-Way "J", more particularly described below.

Lot 7, more particularly described as follows:

Beginning at a point that is on the West Section line of Section 19, Township 1 South, Range

DMWEST #11514729 v

A-30

01008673 Page 31 of 49 Summit County

icicili colé 5 East, of the Salt Lake Base and Meridian, said point of beginning being North 0°33 57" East along said West-line 1115.328 feet from the Southwest corner of said Section 19 (said Southwest corner bearing South 0°33'57" West from the Northwest corner and being the basis of bearing for this description). Thence North 0°33'57" East along said West line 1624.672 feet; thence East 1267.560 feet; thence South 2°52'55" West 369.708 feet; thence South 13 19 28" West 195.256 feet; thence South 20°31'03" West 870.20 feet; thence South 8°25'37" East 136.473 feet; thence South 82°58'01" West 942,105 feet to the point of beginning. Together with and subject to a 50 foot right-of-way designated as Right-of-Way "J", more particularly described below.

S COR

Lot 8, more particularly described as follows:

Beginning at a point that is the Southwest corner of Section 19, Township 1 South Range 5 East, Salt Lake Base and Meridian (said Southwest corner bearing South 0°33'57"/West from the Northwest corner and being the basis of bearing for this description). Thence North 0°33'57'5 East along the West Section line of said Section 19, 1115.328) feet; thence North 82%5801" East 942.101 feet; thence South 32°11'45" East 159.530 feet; thence South 67°14'57" East 168.077 feet: thence North 70°05'47" East 315.356 feet: thence South 6° East 1127.081 feet to the South Section line of said Section 19; thence South 89°23'18" West along said South line 1600.447 feet to the point of beginning. Together with and subject to a 50 foot right-of-way designated as Right-of-Way "J", more particularly described below

Right of Way

A 50 foot right of way, 25 feet on each side of its center line described as follows: Beginning at a point which is North 89,23'18" East along the section line 3902.797 feet and due North 3125.830 feet from the Northwest corner of Section 19, Township 1 South, Range S East, Salt Lake Base and Meridian, which section corner is North 00°33'56" East (used as the basis of bearing of this description) from the Southwest corner of said Section 19: thence North 65°02'14" West 319883 feet; thence North 34°45'20" East 298.203 feet; thence North 80.000 feet; thence North 37°12'29" West 339.006 feet; thence South 20°08'11" West 159.765 feet; thence South 32°28'16" West 130,384 feet; thence South 67°47'48" West 264.622 feet; thence North 59°02'11" West 16.619 feet; thence North 04°05'08" West 140.357 feet; thence North 23°57'45" West 98.489 feet; thence North 64°32'12" West 116.297 Teet; thence South 72°17'25" West 624.600 feet; thence South 55°03'16" West 506.285 feet; thence South 39°14'15" West 387.331 feet; thence South 18°26'06" West 347851 feet; thence South 385549" West 656.544 feet; thence South 06°38'14" West 1384.278 feet; thence South (1)°05'37" West 779.567 feet; thence South 06°57'11" West 206.519 feet; thence South (06°20'25" east 181.108 feet; thence South 15°28'43" East 337.231 feet; thence South 6°50'34" East 251.794 feet; thence South 02°52'55" West 2187.767 feet; thence South 13°19'28" West 195.256 feet; thence South 20°31'03" West 870.20 feet; thence South 08°25'37" West 136.473 feet; thence South 32°11'45" East 159.530 feet; thence South 67°14'57" East 168.077 feet; thence North 70°05'47" East 616.847 feet; thence North 80°22'49" East 299.207 feet; thence North 85°23'14" East 2051.646 feet to its point of intersection with the center line of Right of Way "E". Limited to surface rights only. Together with an easement of egress and ingress over Promontory Ranch Road (Tax Id. #NS-

DMWEST #11514729 v1

A-31

01008673 Page 32 of 49 Summit County

PROM-RD).

ALSO LESS AND EXCEPTING FROM PARCELA THE FOLLOWING DESCRIBED PARCELS:

STOT COR

Elall Cole

PIVOTAL-PROMONTORY SCHOOL PARCEL 'A' Legal Description Revised October 23, 2002

Beginning at a point on the Easterly line of the State of Utah, Division of Parks and Recreation Right of Way, (formerly the Union Pacific Right of Way) said point being South 00°34'53 East along the Section Line 1409.95 feet and East 442.52 feet from the Northwest Corner of Section 23, Township Y South, Range 4 East, Salt Lake Base and Meridian (Basis of Bearing being South 00°34'53" East 5337.62 feet between said Northwest Corner and the Southwest Corner of said Section 23) said point also being the southwest property corner of the Fire Station Parcel; and running thence along said Fire Station Parcel the following two (2) courses: 1) North 78°5811" East 202.36 feet; thence 2) North 19°47'10" West 381.09 feet to the southerly line of the Entry Road Access Easement; thence North 78°58'11" East along said access easement 722.37 feet; thence South 13°03'17" East 199.56 feet to a point of curvature of a 50.00 foot radius curve to the right, the center of which bears South 76°56'43" West; thence Southwesterly along the arc of said curve 3).21 feet through a central angle of 35°45'48"; thence South 22°42'31" West 343.72 feet to a point of curvature of a 150.00 foot radius curve to the left, the center of which bears South 67°17'29" East; thence Southeasterly along the arc of said curve 59.37 feet through a central angle of 22°40'37"; thence South 00°01'54" West 785.67 feet to a point of curvature of a 200.00 foot radius curve to the left, the center of which bears South 89°58'06" East; thence Southeasterly along the arc of said curve 142.89 feet through a central angle of 40°56'06", thence South 40°54'12" East 264.04 feet to a point of curvature of a 200.00 foot radius curve to the left, the center of which bears North 49°05'48" East; thence Easterly along the arc of said curve 158,43 feet through a central angle of 45°23'12"; thence North 89°58'47" West 678.20 feet to said Easterly line of the State of Utah, Division of Parks and Recreation Right of Way; thence along said Easterly Line the following four (4) courses: 1) North 17°1/1'48" West 60.67 feet; thence 2) North 88°45'48" 1011 COTÓ East 52.25 feet; thence 3) North 17806'43" West 719.18 feet; thence 4) North 19°47'10" West \$34.18 feet to the point of beginning.

PIVOTAL-PROMONTORY PROMONTORY RANCH SCHOOL PARCEL B' Legal Description Revised August 08, 2002

Beginning at the Northwest Corner of Section 23, Township 1 South, Range 4 East, Salt Lake Base and Meridian (Basis of Bearing being South 00/3453" East 5337.62 feet

A-32

DMWEST #11514729 v1

01008673 Page 33 of 49 Summit County

10thendlesse 210J between said Northwest Corner and the Southwest Corner of said Section 23); and running thence South 89°36'59" East along the Section Line 1338.03 feet to a non-tangent point of curvature of a 550.00 foot radius curve to the left, the center of which bears North 85°21'47" East, thence Southeasterly along the arc of said curve 55.89 feet through a central angle of 05°49'21"; thence South 10°27'34" East 110.64 feet to a point of curvature of a 450.00 foot radius curve to the right, the center of which bears South 79°32'26" West; thence Southeasterly along the arcoft said curve 241.89 feet through a central angle of 30°47'55"; thence South 20°20'21" West 342.59 feet to a point of curvature of a 150.00 foot radius curve to the left, the center of which bears South 69°39'39" East; thence Southerly along the arc of said curve 87.43 feet through a central angle of 33°23'39' thence South 13°03 Tr East 17.58 feet to a point on the Northerly line of the Entry Access Easement; thence along said Northerly Access Easement the following two (2) courses: 1) South 78°58'11' West 875.47 feet to point of curvature of a 975.00 foot radius curve to the right, the center of which bears North 11°01'49" West; thence 2) Southwesterly along the arc of said curve 55.47 feet through a central angle of 03°15'35" to the Easterly line of the State of Utah, Division of Parks and Recreation Right of Way, (formerly the Union Pacific Right of Way); thence along said Easterly Line the following seven (7) courses: 1) thence North 19°47'10" West 25.16 feet to a non-tangent point of curvature of a 950.00 foot radius curve to the left, the center of which bears North 07°16'05" West; thence 23 Northeasterly along the are of said curve 153.29 feet through a central angle of 09°14'43 thence 3) North 19243 38" West 298.63 feet; thence 4) South 70°16'02" West 153,37 feet; thence 5) North 20°21'29" West 444.80 feet; thence 6) South 75°29'27" West 48,91 feet; thence 7) North 20°05'58" West 344.63 feet to the North Line of said Section 23, Township 1 South, Range 4 East, Salt Lake Base and Meridian; thence South 89°36'59" East along said Section Line 114.14 feet to the point of beginning.

Fire Station Parcel:

Beginning at a point on the Easterly line of the State of Utah, Division of Parks and Recreation Right of Way, (formerly the Union Pacific Right of Way) said point being South 00°34'53 East along the Section Line 1419.95 feet and East 442.52 feet from the Northwest Corner of Section 23, Township Y South, Range 4 East, Salt Lake Base and Meridian (Basis of Bearing being South 00°34'53" East 5337.62 feet between said Northwest Corner and the Southwest Corner of said Section 23); and running thence North (19) 47 10" West along said Easterly line 382.21 feet to a non-tangent point of curvature of a 1025.00 foot radius curve to the left, the center of which bears North 08°21'53" West; thence Northeasterly along the arc of said curve 47.69 feet through a central angle of 02°39'56"; thence North 78°58'11" East 154.86 feet; (thence South 19°47'10" East 381.09) feet; thence South 78°58'11" West 202.36 feet to the point of beginning.

ALSO LESS AND EXCEPTING THE FOLLOWING DESCRIBED PARCELS

Parcel 6 (Land located West of Interstate 80):

Located in Township 1 North, Range 4 East, Salt Lake Base and Meridian

DMWEST #11514729 v²

A-33

01008673 Page 34 of 49 Summit County

(C,O

Containing Parts of:

All the land west of the Western Road Right-of-Way in the Northeast, Northwest, and Southwest Quarters in Section 35

Ciloll Cole

Also Located in Township 1 South, Range 4 East, Salt Lake Base and Meridian Containing Parts of:

Stoll Cole

All the land West of the Western Road Right-of-Way Line (Edot Project I-80-4(4)) in the Northwest and Southwest Quarters in Section 2

All the land West of the Western Road Right-of-Way Line (Udot Project I-80-4(4) in the Northwest and Southwest Quarters in Section 14

ALSO LESS AND EXCEPTING THE FOLLOWING DESCRIBED PARCELS:

All property conveyed to Questar Gas Company and Questar Pipeline Company by Special Warranty Deeds recorded January 6, 2004 as Entry Nos. 684966, 684967, 684968 684969, 684970, in Book 1592 at Pages 724, 726, 728, 731, and 733, Summit County Recorder's Office.

All property conveyed to Snyderville Basin Water Reclamation District by Special Warranty Deeds recorded January 3, 2002 as Entry Nos. 607467 and 607468 in Book 1426 at Pages 762 and 764, Summit County Recorder's Office.

ACCESS EASEMENT NO. 1 (PROMONTORY RANCH ROAD) DESCRIPTION:

A 50.00 foot wide right-of-way lying 25.00 feet each side of the centerline more particularly described as follows:

Beginning at a point which is North 89°42'38" West along the Section line 1097.82 feet and North 2105.78 feet from the Southwest Corner of Section 35, Township 1 North, Range 4 East, Salt Lake Base and Meridian (Basis of Bearing being North 89°42'38" West 4821.42 feet between said Southwest Corner and the Northeast closing Corner of Section 2, Township 1 South, Range 4 East, Salt Lake Base and Meridian), said point also being on the East Right of Way Line of I-80; and running thence South 72°38'09" East 64.86 feet to a point of curvature of a 150.00 foot radius curve to the right, the center of which bears South 17°21'51" West; thence Southeasterly along the arc of said curve 143.34 feet through a central angle of 54°45'11"; thence South 17°52'58" East 56.62 feet to a point of curvature of a 150.00 foot radius curve to the left, the center of which bears North 72°07'02" East; thence Southeasterly along the arc of said curve 143.00 foot radius curve to the right, the center of said curve 445.50 feet through a central angle of 170°10'02"; thence North 08°03'00" West 71.59 feet to a point of curvature of a 150.00 foot radius curve to the right, the center of which bears North 81°57'00" East; thence Northeasterly along the arc 300.59 feet through a central angle of 114°56'12" to a point of reverse curvature of a

A-34

DMWEST #11514729 v1

01008673 Page 35 of 49 Summit County

Cololl Colo 10.10 COR 180.00 foot radius curve to the left, the center of which bears North 16°53'12" East; thence Northeasterly along the arc of said curve 244,28 feet through a central angle of 77°45'28"; thence North 29°07'44" East 171.75 feet to a point of curvature of a 200.00 foot radius curve to the right, the center of which bears South 60°52'16" East; thence Northeasterly along the arc of said curve 218.93 feet through a central angle of 62°43'07" to a point of reverse curvature of a 450.00 foot radius curve to the left, the center of which bears North 01850'51" East; thence Northeasterly along the arc of said curve 434.96 feet through a central angle of 55°22'51" to a point of reverse curvature of a 400.00 foot radius curve to the right, the center of which bears to South 53°32'00" East; thenee Northeasterly along the are of said curve 591.74 feet though a central angle of 84°45'38" to a point of reverse curvature of a 180.00 foot radius curve to the left, the center of which bears North 31°13'38[®] East; thence Northeasterly along the arc of said curve 350.38 feet through a central angle of 111°31'44"; thence North 09°41'54" East 146.94 feet to a point of curvature of a 155.00 foot radius curve to the right, the center of which bear South 80°18'06" East; thence Northeasterly along the arc of said curve 389.47 feet through a central angle of 143°58'01"; thence South 26°20'05") East 504.24 feet to a point of curvature of a 300.00 foot radius curve to the left, the center of which bears North 63°39 55 East; thence Southeasterly along the arc of said curve 188.35 feet through a central angle of 35°58'17"; thence South 62°18'22" East 71.75 feet to a point of curvature of a 1000,00 foot radius curve to the left the center of which bears North 27°41'38" East; thence Southeasterly along the arc of said curve 68.31 feet through a central angle of 03°54'49" to a point of reverse curvature of a 1000.00 foot radius curve to the right, the center of which bears South 23°46'49" West; thence Southeasterly along the arc of said curve 136.98 feet through a central angle of 09.5055"; thence South 58°22'16" East 209.26 feet to a point of curvature of a 150.00 foot radius curve to the right, the center of which bears South 31°37'44" West; thence Southeasterly along the arc of said curve 144.95 feet through a central angle of 55°22'01" to a point of reverse curvature of a 150.00 foot radius curve to the left, the center of which bears North 86°59'45" East; thence Southeasterly along the arc of said curve 185.52 feet through a central angle of 70%51'43" to a point of reverse curvature of a 150.00 foot radius curve to the right, the center of which bears South 16°08'02" West; thence Southeasterly along the arc of said curve 91.93 feet through a central angle of 35°06'58" to a point of compound curvature of a 1275.00 foot radius curve to the right, the center of which bears South 51°15'00" West; thence Southeasterly along the arc of said curve 801.97 feet through a central angle of 36°02'19"; thence South 02°42'41" East 93.53 feet to a point of curvature of a 785.00 foot radius curve to the right, the center of which bears South 87°17'19" West; thence Southerly along the arc of said curve 345.79 feet through a central angle of 25°14'20" Thence South 22°31'39" West 190.55 feet to a point of curvature of a 700.00 foot radius curve to the right, the center of which bears North 67°28'21" West; thence Southwesterly along the arc of said curve 129.99 feet through a central angle of 10°38'24"; thence South 33°10'03" West 258.32 feet to a point of curvature of a 700.00 foot radius curve to the left, the center of which bears South 56°49'57" East; thence Southwesterly along the arc of said curve \$47.82 feet through a central angle of 28°28'09"; thence South 04°41'54" West 61.80 feet to the North Line of said Section 2, Township 1 South, Range 4 East, said point being North 89°42'38" West along the Section Line 241.01/feet from said Northeast Closing Corner Section 2; thence South 04°41'54" West 514.66 Reet to a point of curvature of a 500.00 foot radius curve to the left, the center of which bears South 85°18'06" East; thence Southeasterly along the arc of said curve 186.79

- ALCOR

DMWEST #11514729 v²

A-35

01008673 Page 36 of 49 Summit County

PIOS HOLLS feet through a central angle of 21°24'15"; thence South 16 42'21" East 885.72 feet to a point of curvature of a 300,00 foot radius curve to the right, the center of which bears South 73°17'39" West; thence Southeasterly along the arc of said curve 110.16 feet through a central angle of 21°02'22"; thence South 04°20'01" West 248.60 feet to a point of curvature of a 450.00 foot radius curve to the left, the center of which bears South 85°39'59" East; thence Southeasterly along the arc of said curve 800.99 feet through a central angle of 101°59'05"; thence North 82°20'56" East 265.77 feet to a point of curvature of a 600.00 foot radius curve to the right, the center of which bears South 07°39'04" East; thence Southeasterly along the arc of said curve 759.17 feet through a central angle of 72°29'45"; thence South 25°09'19" East 210.56 feet to a point of curvature of a 825.00 foot radius curve to the left, the center of which bears North 64°50'41" East; thence Southeasterly along the arc of said curve 565.47 feet through a central angle of 39°16'17"; thence South 64°25'36" East 226.18 feet to a point of curvature of a 450.00 foot radius curve to the right, the center of which bears South 25°34'24" West; thence Southeasterly along the arc of said curve 473.86 feet through a central angle of 60°20'02"; thence South 04°05'34" East 248.72 feet to a point of curvature of a 700.00 foot radius curve to the left, the center of which bears North 85%5(426) East; thence Southeasterly along the arc of said curve 880.95 feet through a central angle of 72°06'24"; thence South 76°11'58" East 74.30 feet to a point of curvature of a \$50.00 foot radius curve to the right, the center of which bears South 13°48'02" West; thence Southeasterly along the arc of said curve 343.87 feet through a central angle of 35°49'22' thence South 40°22'36" East 142.99 feet to a point of curvature of a 600.00 foot radius curve to the right, the center of which bears South 49°37/24" West; thence Southeasterly along the arc of said curve 452.28 feet through a central angle of 43°11'24"; thence South 02°48'48" West 426.33 feet to a point of curvature of a 400.00 foot radius curve to the left, the center of which bears South 87°11'12" East; thence Southeasterly along the arc of said curve 388.76 feet through a central angle of 55°41'11"; thence South 52°52'23" East 117.83 feet to a point of curvature of a 250.00 foot radius curve to the right, the center of which bears South \$7°07'37" West; thence Southeasterly along the arc of said curve 162.86 feet through a central angle of 37°19'31,"; thence South 15°32'52" East 482.23 feet to a point of curvature of a 475.00 foot radius curve to the right, the center of which bears South 74°27'08" West; thence Southwesterly along the arc of said curve 698.47 feet through a central angle of 84°15'04"; thence South 68°42'12" West 856.11 feet to a point of curvature of a 450.00 foot radius curve to the left, the center of which bears South 21°17'48" East; thence Southeasterly along the arc of said curve 1316.44 feet through a central angle of 167°36'51"; thence North 81°05'245' East 125.23 feet to a point of curvature of a 200.00 foot radius curve to the right, the center of which bears South 08°54/39" East; thence Southeasterly along the arc of said curve 448.01 feet through a central angle of 128°20'40"; thence South 29°26'01" West 679.84 feet to a point of curvature of a 600.00 foot radius curve to the deft, the center of which bears South 60°33'59" East; thence Southeasterly along the arc of said curve 644.76 feet through a central angle of 61°3411, thence South 32°08'10" East 330.66 feet to the North Line of Section 13, Township 1 South, Range 4 East, Salt Lake Base and Meridian, said point being North 89°11'05" West along the Section Line 2250.17 feet from the Northeast Corner of said Section 13; thence South 32°08'10" East 147.22 feet to a point of curvature of a 300.00 foot radius curve to the left, the center of which bear North 57°51'50" East; thence Southeasterly along the arc of said curve 273.07 feet through a central angle of 52,09'06"; thence South 84 1746" East 148.29 feet to a point of curvature of a 200.00 foot radius curve to the right,

A COR

A COR

DMWEST #11514729 v1

A-36

01008673 Page 37 of 49 Summit County

MORTHERON COR Elected Color the center of which bears South 05°42'44" West; thence Southeasterly along the arc of said curve 367.72 feet through a central angle of 105°20'41"; thence South 21°03'25" West 190.03 feet to a point of curvature of a 675.00 foot radius curve to the right, the center of which bears North 68°56'35" West; thence Southwesterly along the arc of said curve 158.27 feet through a central angle of 13°26'05" to a point of reverse curvature of a 13/75.00 foot radius curve to the left, the center of which bears South 55°30'30" East; thence Southwesterly along the arc of said curve 658.56 feet through a central angle of 27°26'3(5) to a point of reverse curvature of a 350.00 foot radius curve to the right, the center of which bears North \$2°57'01" West; thence Southwesterly along the arc of said curve 156.63 feet through a central angle of 25°38'26"; thence South 32°41'25" West 396.06 feet to a point of curvature of a 925.00 foot radius curve to the right, the center of which bears North 57°18'35" West: thence Southwesterly along the arc of said curve 471.27 feet through a central angle of 29°11'29"; thence South 61°52'54" West 590.62 feet to a point of curvature of a 300.00 foot radius curve to the right, the center of which bears North 28°07'06" West; thence Westerly along the arc of said curve 288.79 feet through a central angle of $55^{\circ}09^{\circ}17''$; thence North 62°57'49") West 531.88 feet to a point of curvature of a 500.00 foot radius curve to the left, the center of which bears South 27°02'11" West; thence Southwesterly along the arc of said curve 855.07 feet through a central angle of 97°59'03"; thence South 19°03'08" West 160.57 feet to a point of curvature of a 600.00 foot radius curve to the right, the center of which bears North 70°56'52" West: thence Southwesterly along the arc of said curve 576.66 feet through a central angle of 55°04'02"; thence South 74°07'10" West 208.56 feet to the West Line of said Section 13, said point being North 00°12'10" East along the Section Line 2118.93 feet from the Southwest Corner of said Section 13; thence South 74°07'10" West 23.37 feet to a point of curvature of a 600.00 foot radius curve to the left, the center of which bears South 15°52'50" East; thence Southwesterly along the arc of said curve 24.79 feet through a central angle of 02°22'01"; thence South 71°45'09" West 198.60 feet to a point of curvature of a 600.00 foot radius curve to the right, the center of which bears North 18°14'51" West; thence Southwesterly along the arc of said curve 211.52 feet through a central angle of 20°11'54"; thence North 88°02'57" West 1206.78 feet to a point of curvature of a 800.00 foot radius curve to the left, the center of which bears South 01°57'03" West; thence Southwesterly along the arc of said curve 1317.81 feet through a central angle of 94°22'51"; thence South 02°25'48" East 321.83 feet to a point of curvature of a 1200.00 foot radius curve to the right, the center of which bears South 87°34'12" West; thence Southwesterly along the arc of said curve 224.47 feet through a central angle of 10°43'04"; thence South 08°17'16" West 200.42 feet to a point of curvature of a 750,00 foot radius curve to the left, the center of which bears South 81°42'44" East; thence Southerly along the arc of said curve 203.57 feet through a central angle of 15°33'07"; thence South 07°15'51" East 185.53 feet to a point of curvature of a 500.00 foot radius curve to the right, the center of which bears South 82°44(09) West; thence Southerly along the arc of said curve 79.81 feet through a central angle of 09°08'44" to the South Line of Section 14, Township 1 South, Range 4 East, Salt Lake Base and Meridian, said point being South 89°45'21" East along the Section Line 207.87 feet from the South Quarter Corner of said Section 14; thence continuing Southerly along the arc of said last mentioned curve 178.03 feet through a central angle of 20°24'04"; thence South 22°16'56" West 178.56 feet to a point of curvature of a 700.00 foot radius curve to the right, the center of which bears North 67:43'04" West; thence Southwesterly along the arc of said curve 789.75 feet through a central angle of 64°38'30";

DMWEST #11514729 v1

A-37

01008673 Page 38 of 49 Summit County

iciol coli thence South 86°55'26" West 732.10 feet to a point of curvature of a 1000.00 foot radius curve to the left, the center of which bears South 03°04'34" East; thence Southwesterly along the arc of said eurve 138.83 feet through a central angle of 07°57'15"; thence South 78°58'11" West 943.91 feet to a point of curvature of a 1000.00 foot radius curve to the right, the center of which bears North 11°01'49" West; thence Southwesterly along the arc of said curve 214.98 feet through a central angle of 12°19'03"; thence North 88°42'46" West 145.43 feet to the East Line of Section 22, Township 1 South, Range 4 East, Salt Lake Base and Meridian, said point being South 00°34'53" East along the Section Line 1042.67 feet from the Northeast Corner of said Section 22; thence North 88°42'46" West 494.23 feet to a point of curvature of a 993.00 foot radius curve to the left, the center of which bears South 01°17'14" West; thence Southwesterly along the arc of said curve 461.64 feet through a central angle of 26°38'M"; thence South 64°39'03" West 544.89 feet to a point of curvature of a 300.00 foot radius curve to the right, the center of which bears North 25°20'5?" West; thence Southwesterly along the arc of said curve 187.39 feet through a central angle of 35°47'22"; thence North 79°33'35" West 197.19 feet to the point of terminus.

in cote

Together with an easement more particularly described as follows:

A COR

Beginning at a point which is South 00°24'17" West along the Section Line 2634.64 feet and West 1025.20 feet from the Northeast Corner of Section 35, Township 1 North, Range 4 East, Salt Lake Base and Meridian (Basis of Bearing being South 00°24'17" West 5268.15 feet between said Northeast Corner and the Southeast Corner of said Section 35; and running thence South 27°41'38" West 60.00 feet; thence North 62°18'22" West 187.74 feet; thence North 28°11'37" West 92.77 feet; thence North 09°39'06" West 17,5.40 feet; thence North 63 39'55" East 60.00 feet; thence South 36°13'26" East 140.25 feet; thence South 32°52'03" East 240.83 feet to the point of beginning.

Containing 1.01 acres more or less.

ACCESS EASEMENT NO 2 (RANCH CLUB TRAIL) DESCRIPTION:

A 50.00 foot wide right of way lying 25.00 feet each side of the centerline more particularly described as follows?

Beginning at a point which is North 89°45'21" West along the Section Line 388.79 feet and North 2036,84 feet from the Southeast Corner of Section 14, Township 1 South, Range 4 East, Salt Lake Base and Meridian (Basis of Bearing being, North 8994521" West along the Section Line 2677.38 feet between said Southeast Corner and the South Quarter Corner of said Section 14, Township b South, Range 4 East); and running thence North 02°37'44" West. 44.37 feet to a point of curvature of a 400.00 foot radius curve to the left, the center of which bears South 87°22'16" West; thence Northwesterly along the arc of said curve 230.79 feet through a central angle of 33°03'30"; thence North 35°41'14" West 284.64 feet to a point of curvature of a \$00.00 foot radius curve to the right, the center of which bears North 54°18'46" East; thence Northwesterly along the arc of said curve 552.55 feet through a central angle of 63°19'05"; thence North 27°37'51" East 54.09 feet to a point of curvature of a 400.00 foot radius curve to the left, the center of which bears North 62,22,09" West; thence Northeasterly along the arc of said curve 262.68 feet through a central angle of 37°37'34";

DMWEST #11514729 v

A-38

01008673 Page 39 of 49 Summit County

Real Cole thence North 09°59'43" West 73.64 feet to a point of curvature of a 500.00 foot radius curve to the right, the center of which bears North 80°00'17" East; thence Northeasterly alone the arc of said curve 397.43 feet through a central angle of 45°32'30"; thence North 35°32'47" East 171.83 feet to a point of curvature of a 500.00 foot radius curve to the left, the center of which bears North 54°27'13" West; thence Northeasterly along the arc of said curve 614.09 feet through a central angle of 70°22'09" thence North 34°49'22" West 189,81 feet to a point of curvature of a 1200.00 foot radius curve to the right, the center of which bears North 55°10'38" East; thence Northwesterly along the arc of said curve 457.83 feet through a central angle of 21°51'36"; thence North 12°57'46" West 260.65 feet to the North Line of Section 14, Township 1, South, Range 4 East, Salt Lake Base and Meridian, said point being North 89°48'16" West along the Section Line 797.55 feet from the Northeast Corner of said Section 14; thence North 12°57'46" West 496.98 feet to a point of curvature of a (1200.00 foot radius curve to the left, the center of which bears South 77°02'14" West; thence Northwesterly along the arc of said curve 294.17 feet through a central angle of 14°02'44"; thence North 27°00'30" West 378.05 feet to a point of curvature of a 200.00 foot radius curve to the right, the center of which bears North 62°59'30" East; thence Northeasterly along the arc of said curve 489.78 feet through a central angle of 140°18'42'; thence South 66°41'48" East 577.49 feet to a point of curvature of a 400.00 radius curve to the left, the center of which bears Northeasterly along the arc of said curve 560.25 feet through a central angle of 80°15'02"; thence North 33°03'10" East 338.89 feet to a point of curvature of a 250.00 foot radius curve to the right, the center of which bears South 56°56'50" East; thence Northeasterly along the arc of said curve 386.52 feet through a central angle of 88°34'59"; thence South 58°21'51" East 51.34 feet to a point of curvature of a 400.00 foot radius curve to the left, the center of which bears North 31°38'09" East; thence Southeasterly along the arc of said curve 388.42 feet through a central angle of 55°38'15"; thence North 65°59'54" East 196.76 feet to a point of curvature of a 1000.00 foot radius curve to the right, the center of which bears South 24°00'06" East; thence Northeasterly along the arc of said curve 357.77 teet through a central angle of 20929'55"; thence North 86°29'49" East 173.12 feet to a point of curvature of a 1000,00 foot radius curve to the left, the center of which bears North 03°30'11" West; thence Northeasterly along the arc of said curve 377.97 feet through a central angle of 21°3921"; thence North 64°50'28" East 213.82 to the point of terminus.

IN COR

A COR

Access Easement No. 3

A \$0.00 foot wide access easement, lying 25.00 feet perpendicularly distant on each side of the following described centerline all within Spine 3 Road right of ways; and being more particularly described as follows:

Beginning at a point located North 89°11'05" West 2406.90 feet and South 2121.36 feet from the Northeast Corner of Section 13, Township & South, Range 4 East, Salt Lake Base and Meridian (Basis of Bearing being North 89°11'05" West 5232.98 feet between the Northwest Corner and the Northeast Corner of said Section 13, both corners being found monuments) said point being on the center line of Right not Ranch Road (a.k.a. Access Easement No. 1) and running thence South 44 1943 East 111.69 feet to a point of curvature of a 217.00 foot radius curve to the right, the center of which bears South 45,40,17" West, thence along

A-39

DMWEST #11514729 v

01008673 Page 40 of 49 Summit County

JETOIL COLO A COR the arc of said curve 153,33 feet through a central angle of 40°29'00"; thence South 03°50'43" East 259.19 feet to a point of curvature of a 400.00 foot radius curve to the right, the center of which bears South 86 09'17" West, thence along the arc of said curve 238.45 feet through a central angle of 34 09'20"; thence South 30 18'37" West 157.39 feet to a point of curvature of a 400.00 foot radius curve to the left, the center of which bears South 59 41'23" East, thence along the arc of said curve 171.83 feet through a central angle of 24 36'44"; thence South 05 41 53" West 47.47 feet to a point of curvature of a 325.00 (foot radius curve to the right, the center of which bears South 84°18'07" West, thence along the arc of said curve \$3.08 feet through a central angle of 26 59'11"; thence South 32 41'04" West 195.38 feet to a point of curvature of a 247,00 foot radius curve to the left, the center of which bears South 56 42'46" East, thence along the arc of said curve 140.85 feet through a central angle of 32°40'17"; thence South 02°34'23" West 41.05 feet to a point of curvature of a 250.00 foot radius curve to the right, the center of which bears North 87 25'37" West, thence along the arc of said curve 218.92 feet through a central angle of 50 10'19"; thence South 52 44'42" West 309.34 feet to a point of curvature of a 750.00 foot radius curve to the left, the center of which bears South 37 15'18" East, thence along the arc of said curve 169.24 feet through a central angle of 12 55'45" to a point of compound curvature of a 265.00 foot radius curve to the left, the center of which bears South 50°11'03" East, thence along the arc of said curve 173.69 feet through a central angle of 37 33'16" to a point of reverse curvature of a 400.00 foot radius curve to the right, the center of which bears North 87°44'19" West, thence along the arc of said curve 201,52 feet through a central angle of 28 51'55"; thence South 30 47 49" West 206.88 feet to a point of curvature of a 275.00 foot radius curve to the left, the center of which bears South 59 12'11" East, thence along the arc of said curve 218.02 feet through a central angle of 45 25'29" to a point of compound curvature of a 385.00 foot radius curve to the left, the center of which bears North 75 22'20" East, thence along the arc of said curve 264.48 feet through a central angle of 39 21 37"; thence South 53 59'17" East 100.94 feet to a point of curvature of a 500.00 foot radius curve to the right, the center of which bears South 36 00'43" West, thence along the arc of said curve 397.79 feet through a central angle of 45 35'00"; thence South 08 24 17" East 188.50 feet to a point of curvature of a 1275.00 foot radius curve to the left the center of which bears North 80 35'43" East, thence along the arc of said curve 59.98 feet through a central angle of 2 41'43"; thence South 11°06'00" East 99.26 feet to a point of curvature of a 750.00 foot radius curve to the right, the center of which bears South 78 54'00" West, thence along the arc of said curve 196.22 feet through a central angle of 14 59'24"; thence South 04 12'32" West 403.04 feet to a point of curvature of a 575.00 foot radius curve to the right, the center of which bears North 85°47'28" West, thence along the arc of said curve 213.39 feet through a central angle of 21°15'46"; thence South 25°28'18" West 64.72 feet to a point of curvature of a 350.00 foot radius curve to the left, the center of which bears (South 64 31'42" East, thence along the arc of said curve 173.27 feet through a central angle of 28°21'54" to a point of reverse curvature of a 375.00 foot radius curve to the right, the center of which bears South 87°06'24" West, thence along the arc of said curve 15066 feet through a central angle of 23°01'09"; thence South 2007'33" West 258.06 feet to a point of curvature of a 250.00 foot radius curve to the left, the center of which bears South 69 52'27" East, thence along the arc of said curve 116.85 feet through a central angle of 26°46'50"; thence South 06°39'17" East 119.58 feet to a point of curvature of a 350 00 foot radius curve to the right, the center of which bears South 83 20'43" West, thence along the arc of said curve 155.45 feet through a central angle of 25°26'53"; thence

DMWEST #11514729 v1

A-40

01008673 Page 41 of 49 Summit County

ALCOR

and Cole South 18°47'36" West 97 52 feet to a point of curvature of a 400.00 foot radius curve to the right, the center of which bears North 71°12'24" West, thence along the arc of said curve 141.87 feet through a central angle of 20°19'17" to a point of reverse curvature of a 225.00 foot radius curve to the left, the center of which bears South 50°53'07" East, thence along the arc of said curve 186.77 feet through a central angle of 47°33'34"; thence South 08°26'41" East 53,13 feet to a point of curvature of a 250.00 foot radius curve to the right, the center of which bears South 81°33'19" West, thence along the arc of said curve 155.36 feet through a central angle of 35°36'23"; thence South 27°09'42" West 359.92 feet to a point of curvature of a 700.00 foot radius curve to the left, the center of which bears South 62 50'18" East, thence along the arc of said curve 150.69 feet through a central angle of 12 20'03" to a point of reverse curvature of a 250.00 foot radius curve to the right, the center of which bears North 75 10'21" West, thence along the arc of said curve 108.45 feet through a central angle of 24°51'14" to a point of reverse curvature of a 500,00 foot radius curve to the left, the center of which bears South 50 19'07" East, thence along the arc of said curve 79.68 feet through a central angle of 9°07'51" to a point of compound curvature of a 300.00 foot radius curve to the left the center of which bears South 59°26'58" East, thence along the arc of said curve 50.06 feet through a central angle of 93336" the point of terminus.

A COR

CORE

Access Easement No. 4

A 50.00 foot wide access easement, lying 25.00 feet perpendicularly distant on each side of the following described centerline all within Nicklaus Valley Road right of way; and being more particularly described as follows:

Beginning at a point which bears South 89933'14" East along the Section Line 2344.70 feet and South 1201.49 feet from the Northwest Corner of Section 24, Township 1 South, Range 4 East, Salt Lake Base and Meridian (Basis of Bearing being South 89933'14" East 5306.90 feet between the Northwest Corner and the Northeast Corner of said Section 24, both corners being found monuments) said point being on Spine 3 Road Access Easement No. 3 and running thence South 76°01'53" East 54.91 feet to a point of curvature of a 200.00 foot radius curve to the right, the center of which bears South 13:38'07" West, thence along the arc of said curve 169.95 feet through a central angle of 48'41'15"; thence South 27,20'38" East 66.20 feet to a point of curvature of a 210.00 foot radius curve to the left, the center of which bears North 69°39'22" East, thence along the arc of said curve 156.82 feet through a central angle of 42°47'14"; thence South 70°07'52" East 53.83 feet to a point of curvature of a 235.00 foot radius curve to the left, the center of which bears North 19°52'08" East, thence along the arc of said curve 270.96 feet through a central angle of 66 03'51", thence North 43 48'17" East 187.32 feet to a point of curvature of a 225.00 foot radius curve to the right, the center of which bears South 46 11/43 East, thence along the arc of said curve 198.04 feet through a central angle of 50°25'51'S thence South 85°45'52" East 272.71 feet to a point of curvature of a 200.00 foot radius ourve to the right, the center of which bears South 0414'08" West, thence along the arc of said curve 216.96 feet through a central angle of 62 09 15% thence South 23 36'37' East 99.96 feet to a point of curvature of a 400.00 foot radius curve to the left, the center of which bears North 66 23'23" East, thence along the arc of said curve 138.62 feet through a central angle of 19°51'25" to a point of reverse curvature of a 700.00 foot radius curve to the right, the center of which bears South 46 32'02" West, thence along the arc of said curve 136.94 feet through a central angle of 11 12'3 t" to the point of terminus.

DMWEST #11514729 v²

A-41

01008673 Page 42 of 49 Summit County

Access Easement No. 5

A 50.00 foot wide access easement, lying 25.00 feet perpendicularly distant on each side of the following described centerline all within Golden Bear Loop Road right of way; and being more particularly described as follows:

ATTENDING COTÉ

AMERCI

Afficial Colé

Beginning at a point which bears South 89°33'14" East along the Section Line 3504.75 feet and South 1240.41 feet from the Southwest Corner of Section 13, Township 1 South, Range 4 East, Salt Lake Base and Meridian (Basis of Bearing being South 89°33'14" East 5306.90 feet between the Southwest Corner and the Southeast Corner of said Section 13, both corners being found monuments) said point being on Nicklaus Valley Road Phase A Access Easement No. 4 and running thence North 04°14'08" East 90.19 feet to a point of curvature of a 225.00 foot radius curve to the left, the center of which bears North 85°45'52" West, thence along the arc of said curve 228.23 feet through a central angle of $58^{\circ}07'05''$ to a point of reverse curvature of a 400.00 foot radius curve to the right, the center of which bears North 36°07'03" East, thence along the arc of said curve 424.76 feet through a central angle ∂f 60°50'34"; thence North 06°57'37" East 446.46 feet to a point of curvature of a 500.00 foot radius curve to the right, the center of which bears South 83°02'23" East, thence along the arc of said curve 269.40 feet through a central angle of 30°52'15" to a point of reverse curvature of a 1200.00 foot radius curve to the left, the center of which bears North 52°10'08" West, thence along the arc of said curve 634.85 feet through a central angle of 30°18'43"; thence North 07°31'09" East 343.45 feet to a point of curvature of a 1200.00 foot radius curve to the right, the center of which bears South 82°28'51" East, thence along the arc of said curve 410.40 feet through a central angle of 19°35'43" to a point of reverse curvature of a 800.00 foot radius curve to the left, the center of which bears North 62°53'08" West, thence along the arc of said curve 211.60 feet through a central angle of 15°09'18" to a point of reverse curvature of a 800,00 foot radius curve to the right, the center of which bears South 78°02'26" East, thence along the arc of said curve 243.81 feet through a central angle of 17°27'42"; thence North 29°25'16" East 234.58 feet to a point of curvature of a 400.00 foot radius curve to the left, the center of which bears North 60°34'44" West, thence along the arc of said curve 219.74 feet through a central angle of 31°28'34" to a point of reverse curvature of a 400.00 foot radius curve to the right, the center of which bears North 87°56'42" East, thence along the arc of said curve 336.51 feet through a central angle of 48°12'08" to a point of reverse curvature of a 200.00 foot radius curve to the left, the center of which bears North 43°51'10" West, thence along the arc of said curve 313.00 feet through a central angle of 89°40'00" to a point of reverse curvature of a 130.00 foot radius curve to the right, the center of which bears North 46°28'50" East, thence along the arc of said curve 181.02 feet through a central angle of 79°46'55" to a point of compound curvature of a 4000.00 foot radius curve to the right, the center of which bears South 53°44'15" East, thence along the arc of said curve 686.75 feet through a central angle of 9°50'13" to a point of reverse curvature of a 125.00 foot radius curve to the left, the center of which bears North 43°54'02" West, thence along the arc of said curve 257.96 feet through a central angle of 118°14'21" to a point of reverse curvature of a 170.00 foot radius curve to the right, the center of which bears North 17°51/3(2) East, thence along the arc of said curve 414.62 feet through a central angle of 139°44'33" to a point of reverse curvature of a 300.00 foot radius

DMWEST #11514729 v1

A-42 01008673 Page 43 of 49 Summit County

A COR curve to the left, the center of which bears North 22°23'50. West, thence along the arc of said curve 222.20 feet through a central angle of 42°26'12", thence North 25°09'58" East 399.34 feet to a point of curvature of a 500.00 foot radius curve to the right, the center of which bears South 64°5002" East, thence along the arc of said curve 316.21 feet through a central angle of 36°14'05"; thence North 61°24'03" East 94.02 feet to a point of curvature of a 135.00 foot radius curve to the right, the center of which bears South 28 35 57" East, thence along the arc of said curve 362.52 feet through a central angle of 153 51 31"; thence South 35°15'34" West 92.44 feet to a point of curvature of a 350.00 foot radius curve to the left, the center of which bears South 54944'26" East, thence along the arc of said curve 346.78 feet through a central angle of 56°46'08" to a point of reverse curvature of a 200.00 foot radius curve to the right, the center of which bears South 682926" West, thence along the arc of said curve 180.89 feet through a central angle of 51°49'21" to a point of reverse curvature of a 250.00 foot radius curve to the left, the center of which bears South 59°41'13" East, thence along the arc of said curve 144.65 feet through a central angle of 33°09'06"; thence South 02°50'19" East 228.08 feet to a point of curvature of a 750.00 foot radius curve to the left, the center of which bears North 87°09'41." East, thence along the arc of said curve 154.73 feet through a central angle of 11°49/15 (To a point of reverse curvature of a 500.00 foot radius curve to the right, the center of which bears South 75°20'26" West, thence along the arc of said curve 273.67 feet through a central angle of 31°21'35" to a point of reverse curvature of a 400.00 foot radius curve to the left, the center of which bears South 73°17'59" East, thence along the arc of said curve 269.09 feet through a central angle of 38°32'40"; thence South 21°50'39" East 383.36 feet to a point of curvature of a 100.00 foot radius curve to the right. the center of which bears South 68°09'21" West, thence along the arc of said curve 174.02 feet through a central angle of 99°42'32" to a point of reverse curvature of a 125.00 foot radius curve to the left, the center of which bears South 12°08'07" East, thence along the arc of said curve 184.49 feet through a central angle of 84°33'54"; thence South 06°42'01" East 553.17 feet to a point of curvature of a 200.00 foot radius curve to the right, the center of which bears South 83°17'59" West, thence along the arc of said curve 235.50 feet through a central angle of 67°27'54"; thence South 60°45'53" West 161,43 feet to a point of curvature of a 200.00 foot radius curve to the left, the center of which bears South 29°14'07" East, thence along the arc of said curve 137.55 feet through a central angle of 39°24'15", thence South 21°21'38" West 489.31 feet to a point of curvature of a 300.00 foot radius curve to the right, the center of which bears North 68°38'22" West, thence along the arc of said curve 189.41 feet through a central angle of 36°10'26" to a point of reverse curvature of a 180.00 foot radius curve to the left, the center of which bears South 32°27'56" East, thence along the arc of said curve 138.08 feet through a central angle of 43°57/12° to a point of reverse curvature of a 495.00 foot radius curve to the right, the center of which bears North 76°25'08" West, thence along the arc of said curve 164.84 feet through a central angle of 19°04'49" to a point of reverse curvature of a 280.00 foot radius curve to the left, the center of which bears South \$7(20'19" East, thence along the arc of said curve 102.41 feet through a central angle of $20^{\circ}52^{\circ}3^{\circ}$ to a point of reverse curvature of a 420.00 foot radius curve to the right, the center of which bears North 78°17'42" West, thence along the arc of said curve 136.51 feet through a central angle of 18°37'20[#] to a point of reverse curvature of a 480.00 foot radius curve to the left, the center of which bears South 59°40'22" East, thence along the arc of said curve 48.65 feet through a central angle of 5°48'26"; thence South 24°31'12" West 62.95 feet to a point of curvature of a 480.00 foot radius curve to the left, the center of which

DMWEST #11514729 v1

A-43

01008673 Page 44 of 49 Summit County

(2,6

Elloll Cole bears South 65°28'48" East, thence along the arc of said curve 116.48 feet through a central angle of 13°54'12"; thence South 10°37'00" West 101.31 feet to a point of curvature of a 1000.00 foot radius curve to the right, the center of which bears North 79°23'00" West, thence along the arc of said curve 251.10 feet through a central angle of 14°23°14" to a point of reverse curvature of a 500.00 foot radius curve to the left, the center of which bears South 64°59'46" East, thence along the arc of said curve 81.52 feet through a central angle of 9°20'29" to a point of reverse curvature of a 600.00 foot radius curve to the right, the center of which bears North 74°20'15" West, thence along the arc of said curve 190.27 feet through a central angle of 18°10'10" to a point of reverse curvature of a 725.00 foot radius curve to the left, the center of which bears South 56°10'05" East, thence along the arc of said curve 501.87 feet through a central angle of 39°39'45" to a point of reverse curvature of a 500,00 foot radius curve to the right, the center of which bears South 84°10'10" West, thence along the arc of said curve 67.43 feet through a central angle of 7°43'35"; thence South @P°53'45" West 260.07 feet to a point of curvature of a 750.00 foot radius curve to the right, the center of which bears North 88°06'15" West, thence along the arc of said curve 110.27 feet through a central angle of 8°25'27" to a point of compound curvature of a 400.00 foot radius curve to the right, the center of which bears North 79°40'48" West, thence along the arc of said curve 301.91 feet through a central angle of 43°14'43"; thence South \$3°33'55" West 75.74 feet to Access Easement "No. 4" of Promontory, Nicklaus Valley Road and the point of terminus the sidelines of said easement to be lengthened or shortened so as to terminate on said Easement "No. 4".

A COR

(2,6

Access Easement No. 6

A 50.00 foot wide access easement, lying 25.00 feet perpendicularly distant on each side of the following described centerline all within Galt's Gulch Road right of way, and being more particularly described as follows:

Beginning at a point which bears North 00°35'51" West along the Section Line 4868.11 feet and East 83.88 feet from the Southeast Corner of Section 13, Township 1 South, Range 4 East, Salt Lake Base and Meridian (Basis of Bearing being South 89°33'14" East 5306.90 feet between the Southwest Corner and the Southeast Corner of said Section 13, both corners being found monuments) said point being on Golden Bear Loop Access Easement No. 5 and running thence North 00°46'32" West 21.00 feet to a point of curvature of a 125.00 foot radius curve to the right, the center of which bears North 89°13'28" East, thence along the arc of said curve 105.49 feet through a central angle of 48°21'18"; thence North 47°34'46" East 120.04 feet to a point of curvature of a 1200.00 foot radius curve to the right, the center of which bears North 42°25'14" West, thence along the arc of said curve 279.97 feet through a central angle of 13°22'04"; thence North 34°12'42" East 81,96 feet to a point of curvature of a 750.00 foot radius curve to the left, the center of which bears South 55°47'18" East, thence along the arc of said curve 158.57 feet through a central angle of 12°06'50"; thence North 46°19'32" East 21637 feet to a point of curvature of a 1000.00 foot radius curve to the left, the center of which bears South 43°40'28" East, thence along the arc of said curve 144.62 feet through a central angle of 8°17'11" to a point of reverse curvature of a 500.00 foot radius curve to the left, the center of which bears North 35°23'17" West, thence along the arc of said curve 165.78 feet through a central angle of 18°59'49" to a point of reverse curvature of a 200.00 foot radius curve to the right, the center of which bears South 54°23'06" East, thence

DMWEST #11514729 v

A-44

01008673 Page 45 of 49 Summit County

10thelloll Colé Stocill Color along the arc of said curve 98.35 feet through a central angle of 28°10'26" to a point of reverse curvature of a 200.00 foot radius curve to the left, the center of which bears North 26°12'40" West, thence along the arc of said curve 91.63 feet through a central angle of 26°15'00"; thence North 37°32'20" East 194.08 feet to a point of curvature of a 200.00 foot radius curve to the left, the center of which bears North 52°27'40" West, thence along the arc of said curve 78.49 feet through a central angle of 22°29'09"; thence North 15°03'11" East 222.53) feet to a point of curvature of a 200.00 foot radius curve to the left, the center of which bears North 74°56'49" West, thence along the arc of said curve 49.05 feet through a central angle of 14°03'03" to a point of reverse curvature of a 200.00 foot radius curve to the right, the center of which bears South 88°59'52" East, thenee along the arc of said curve 68.83 feet through a central angle of 19°43'06"; thence North 20°43'14" East 91.76 feet to a point of curvature of a 300.00 foot radius curve to the left, the center of which bears North 69°16'46" West, thence along the arc of said curve 184.85 feet through a central angle of 21°10'58"; thence North 00°27'44" West 226.82 feet to a point of curvature of a 600.00 foot radius curve to the right, the center of which bears North 89°32'16" East, thence along the arc of said curve 839.48 feet through a central angle of 80°09'51"; thence North 79°42'07" East 162.58 feet to a point of curvature of a 350.00 foot radius curve to the right, the center of which bears South 10°17'53" East, thence along the arc of said curve 235.22 feet through a central angle of 38°30'24"; thence South 61°47'29" East 300,02 feet to a point of curvature of a 600.00 foot radius curve to the left, the center of which bears North 28°12'31" East, thence along the arc of said curve 220.11 feet through a central angle of 21°01'09"; thence South 82°48'38" East 285,43' feet to a point of curvature of a 350.00 foot radius curve to the right, the center of which bears South 07°11'22" West, thence along the arc of said curve 176.50 feet through a central angle of 28°53'38"; thence South 53°55'00" East 40.02 feet to a point of curvature of a 600.00 foot radius curve to the left, the center of which bears North 36°05 00 East, thence along the arc of said curve 122.70 feet through a central angle of 11°43'02"; thence South 65°38'02" East 119.29 feet to a point of curvature of a 500.00 foot radius curve to the right, the center of which bears South 24°21'58" West, thence along the arc of said curve 93.97 feet through a central angle of 10°46'07"; thence South 54°51'55" East 154.69 feet to a point of curvature of a 225.00 foot radius curve to the right, the center of which bears South 35°08'05" West, thence along the arc of said curve 255.72 feet through a central angle of 65°07'05" to a point of curvature of a 150.00 foot radius curve to the left, the center of which bears South 79°44'50" East, thence along the arc of said curve 228.46 feet through a central angle of 87°16'01"; thence South 77°00'51" East 230(35 feet to a point of curvature of a 1000.00 foot radius curve to the left, the center of which bears North 12%5909% East, thence along the arcor said curve 65.99 feet through a central angle of 3°46'51"; thence South 80°47'42" East 64.02 feet to a point of curvature of a 400.00 foot radius curve to the right, the center of which bears South 09°12'18" West, thence along the arc of said curve 146.05 feet through a central angle of 20255'11"; thence South 59°52319 East 73.14 feet to a point of curvature of a 500.00 foot radius curve to the left, the center of which bears North 30007'29" East, thence along the arc of said curve 215.11 feet through a central angle of 24°39'01"; thence South 84°31'32" East 319.43 feet to a point of curvature of a 350.00 foot radius curve to the right, the center of which bears South 05°28'28" West, thence along the arc of said curve 558.25 feet through a central angle of 91°23'11"; thence South 06%51'39" West 244.68 feet to a point of curvature of a 500.00 foot radius curve to the left, the center of which bears South \$3°08'21" East, thence along the arc of said curve 45.47

A COR

DMWEST #11514729 v1

A-45

01008673 Page 46 of 49 Summit County

3101 COR Eleil Cole feet through a central angle of 5°12'38"; thence South 0K 39'01" West 132.10 feet to a point of curvature of a 100,00 foot radius curve to the left, the center of which bears South 88°20'59" East, thence along the arc of said curve 68.80 feet through a central angle of 39°25'16"; thence South 37°46'15" East 16.59 feet to the point of terminus.

C.06

WEST GATE HOUSE BOUNDARY DESCRIPTION:

A parcel of land located in the northwest quarter of Section 23, Township 1 South, Range 4 East, Salt Lake Base and Meridian, Summit County, Utah being more particularly described as follows:

Beginning at a point which bears North 89°36'59" West along the north line of said Section 23 772.27 feet and South 762.23 feet from the North Quarter Corner of Section 23. Township 1 South, Range 4 East, Salt Lake Base and Meridian, Summit County, Utah, (Basis of bearing being North 89°36'59" West 2,672.06 feet between the North Quarter Corner of said Section 23 and the Northwest Corner of said Section 23, Township 1 South, Range 4 East, Salt Pake Base and Meridian), and running thence South 03°04'34" East 60.00 feet; thence South 70°38'35" West 236.16 feet; thence North 84°50'37" West 88.49 feet; thence North 73°53'32" West 162.92 feet, thence North 03°04'34" West 60.00 feet; thence North 75°11'14" East 92.69 feet, thence North 89°47'02" East 377.86 feet to the Point of Beginning. Containing 49,368 square feet or 1.13 acres, more or less.

NICKLAUS GOLF POND PARCEL BOUNDARY DESCRIPTION:

This parcel is contained within Parcel SS-69-B-12

A parcel of land located in the northwest quarter of Section 18, Township 1 South, Range 5 East, Salt Lake Base and Meridian, Summit County, Utah being more particularly described as follows:

Beginning at a point from the Northwest Corner of Section 18, Township 1 South, Range 5 East, Salt Lake Base and Meridian, Summit County, Utah, (Basis of bearing being South 00°35'51" East 5,311.76 feet between the Northwest Corner of said Section 18 and the Southwest Corner of said Section 18, Township 1 South, Range 5 East, Salt Lake Base and Meridian), and running thence North 89°00'11" East along the north line of Section 18 399.78 feet; thence South 34°12'42' West 35.58 feet to a point of curvature of a 1,175.00 foot radius curve to the right, the center of which bears North 55°47'18" West; thence southwesterly 274.14 feet along the arc of said curve through a central angle of 13°22'05"; thence South 47°34'46" West 120.04 feet to a point of curvature of a 150.00 foot radius curve to the left, the center of which bears South 42°25'14" East; thence southwesterly 113.38 feet along the arc of said curve through a central angle of 43°18'28" to a point of reverse curvature of a 15,00 foot radius curve to the right, the center of which bears North 85°43'42" West; thence southwesterly 18.84 feet along the arc of said curve through a central angle of 71°57'17" to a point of reverse curvature of a 160.00 foot radius curve to the left, the center of which bears South 13°46'25" East; thence westerly 41.40 feet along the arc of said curve

A-46

DMWEST #11514729 v1

01008673 Page 47 of 49 Summit County

2 CON through a central angle of 14°49'32"; thence South 61,24'03" West 10.40 feet; thence North 00°35'51" West 443, 13 feet to the Point of Beginning Containing 92,440 square feet or 2.12 acres, more or less.

C,O^R

MRW OFFICE PARCEL

A parcel of land lying in the Northwest Quarter of Section 23, Township 1 South, Range East, Salt Lake Base & Meridian, Summit County, Utah, more particularly described as follows:

Beginning at a point on the northerly line of said Section 23, said point being South 89°36'59" East a distance of 1438.51 feet along said northerly line from the Northwest corner of said Section 23; said point also being on the easterly line of 100.00 foot right-ofway, thence leaving point of beginning and said right-of-way and continuing along said northerly section line South 89°36'59 East a distance of 222.47 feet, thence leaving said northerly section line South 08947'25" East a distance of 211.12 feet; thence South 80°41'32" West a distance of 223.23 feet to a point on a non-tangential 550.00 foot radius curve to the left, center bears North 89°53'35" West, said point being on the easterly line of said 100.00 foot fight-of-way; thence along said right-of-way and along the arc of said curve through a central angle of 10°33'59", a distance of 101.43 feet; thence continuing along said right-of-way North 10°27'34" West a distance of 110.64 feet to a point on a 450.00 foot radius curve to the right, thence continuing along said right-of-way and along the arc of said curve through a central angle of 04°42'10", a distance of 36.94 feet to said point of beginning.

WELL 15-C PARCEL (PARCEĽS A & B)

PARCEL A

Easement A Parcel

A parcel of land lying in the Northwest Quarter of Section 14, Township 1 South, Range 4 East Salt Lake Base & Meridian, Summit County, Utah, said parcer being a portion of the Bison Bluffs Subdivision, Entry Number 751726 in the Office of the Summit County Recorder, more particularly described as follows:

Said Parcel being a portion of Common Area - Tract 1 of said subdivision plat; Beginning at the westerly corner of said Common Area Tract Land running thence along the northerly boundary of said Bison Bluffs Subdivision North 56°03'07" East a distance of 92.60 feet; thence leaving said northerly boundary South 34°32'58" East a distance of 19.96 feet to a point on the northeasterly line of the MRWSSD PARCEL, as shown on said plat; thence along said northeasterly line North 7625'47" West a distance of 24:65 feet; thence along then northwesterly line South 15°14'33" West a distance of 100.63 feet to a point on the

DMWEST #11514729 v

A-47 01008673 Page 48 of 49 Summit County Strictell COPY Ell COPT Stell Color easterly right-of-way of Palomino Trail; thence along said easterly right-of-way North 33°56'53" West a distance of 67.55 feet to said point of beginning UM

PARCEL B

Easement B Parcel: (\circ)

A parcel of land lying in the Northwest Quarter of Section 14, Fownship 1 South, Range 4 East., Salt Lake Base & Meridian, Summit County, Utah, more particularly described as follows: ·

Said parcel being adjacent to and contiguous with the northwesterly boundary of the Bison Bluffs Subdivision, Entry Number 751726 in the Office of the Summit County Recorder, said area beginning at the westerly corner of said Common Area Tract 1; thence leaving said plat boundary, North 33°56'53" West a distance of 4.17 feet to a point on a 50.00 foot radius curve to the right, thence along the arc of said curve through a central angle of 38°04'19" a distance of 33.22 feet; thence North 04°07'26" East a distance of 37.72 feet to a point on a 75.00 foot radius curve to the left, thence along the arc of said curve through a central angle of 27°15'49", a distance of 35.69 feet; thence North 66°51'37" East a distance of 68.40 feet to a point on a non-tangential curve 143.40 foot radius curve to the right, center bears South 66931'37" West; thence along the arc of said UMONTELOU curve through a central angle of 24°12'13", a distance of 60.58 feet; thence South 34°32'58" East a distance of 28.67 feet to said northwesterly boundary of Bison Bluffs Subdivision; thence along said boundary South 5603'07" West a distance of 9260 feet to said point of beginning.

ICICII COPY DMWEST #11514729 v1

S.

31011 COPS

UM

UMORTICICIL

ATTEICIL COPY A-48

01008673 Page 49 of 49 Summit County

COPT

UMORALEICILCOPY

UMORTHEICH COPY

, CO(0)