## Jell Colo WHEN RECORDED MAIL T

Paxton R. Guymon, Esq. Miller Guymon, P.C. 165 S. Regent St. Salt Lake City, Utah 84111

# Helell COP 3 09:39:12 AM B:

3000 6019

UMONTHEICH COPY SPRIGGS SUMMIT COUNTY RECORD 166.00 BY MILLER GUYMON 

0.5

enell Co

### AFFIDAVIT OF CORRECTIVE RECORDING

## UMONTELE STATE OF UTAE

COUNTY\_OF Kathryn A. Kunkel, being first duly sworn on her oath, deposes and states as follows: I am the former President of the Summit Park Hømeowners Association (the 1.

HOA"). At all times relevant to the matters set forth herein, I was the President of the HOA. am over the age of 18 and am personally familiar with the matters set forth herein. If called to testify, I could competently testify with respect to such matters.

:ss.

On March 6, 2000, the HOA caused to be recorded with the Summit County 2. Recorder that certain Amended and Restated Declaration of Restrictive Covenants for Summit Park Subdivision, as entry number 00560639 in book 01309, at pages \$1415-01470 (the "CC&Rs"). As President of the HOA, I was personally involved in the creation of the CC&Rs and was familiar with its contents, also confirmed that they were created with the necessary consents.

The CC&Rs as recorded are missing certain pages, namely pages 4, 6, 8, 10 and 3. 12. I do not know why those pages are missing from the recording, except to say it was simply a ministerial mistake.


4. (6) Attached hereto as Exhibit "A" is the true and correct version of the CC&Rs that were intended by the HOA to be recorded, and which are in effect against the applicable real property (the "Full CC&Rs"). For simplicity of recording this Affidavit, I have not attached all of the signature pages that were recorded with the CC&Rs, to the attached Full CC&Rs. However, the signature pages were correct at the time of recording, and were attached to the Full CC&Rs that should have been recorded, but for this ministerial mistake.


Further affiant sayeth not.


UIDOATEC Dated this Jul day of April, 2013 Jat CUMOLITICIOII

UMOSTICIONCO Kathryn A. Kunkel, Fresident of the Summit Park Homeowners Association

On this <u>3</u> <u>co</u> day of April, 2013, Kathryn A. Kunkel personally appeared before me in her capacity as President of the Summit Park Homeowners Association, and affixed her signature to this Affidavit of Corrective Recording.







## UMONING COPY AMENDED AND RESTATED DECLARATION OF RESTRICTIVE COVENANTS FOR SUMMIT PARK SUBDIVISION

Alciol COPY

UMOMBICIU

CORT

UMORTEN

UTROFFICION COPY

This Amended and Restated Declaration of Restrictive Covenants is made and executed effective the 2 day of March, 2000.

WHEREAS, various restrictive covenants have been imposed upon the Summit Park Plat A pursuant to various documents which have been recorded in the Office of the Summit County Recorder, including

> Restrictions on Summit Park Subdivision, January 11, 1957, and recorded on Feb. 13, 1957 as Entry No. 87566; and

WHEREAS, as evidenced by the various written acknowledgments attached hereto, a majority of the current owners of the various lots within the above-referenced Plat of Summit Park Subdivision have voted to amend these restrictive covenants in various respects, to establish a uniform set of restrictive covenants that apply to the above-referenced Plats of Summer Park Subdivision, in order to enhance and protect the value, desirability and attractiveness of the Summit Park Subdivision, and to restate said restrictive covenants in their entirety; and

WHEREAS, the Summit Park Homeowners Association, a Utah nonprofit corporation, is current than existence, and it is desirable to make membership in that Association mandatory for all of the owners of lots within each of the above-referenced Plats of Summit Park Subdivision, and to delegate and assign to that Association the powers of maintaining, administrating and enforcing the restrictive covenants, and collecting and disbursing funds pursuant to the assessments and charges, at as set forth below.

NOW THEREFORE, a majority of the current owners of the various lots within the UMOMPLEICHCOP JC. Mowin Molecularity Million JANOATHERON JIMONTICICII COP above-referenced Plat of Summit Park Subdivision, do hereby make the following Declaration.

Page 5 of 17 Summit Sountv 00968111 F

Coll Coler

UMORIEICIL COPY

UMORIELEU

Umonitection

Umontelelle

UMACHINELOW

# UMONTELEILCOPY ARTICLET MORTHERED COPY

2019A 1.01 <u>Property</u>. The property subject to this Declaration shall be all of the lots collectively "Lots" and individually "Lot") within Summit Park Plat A as recorded in the Office of the Summit County Recorder.

(REMAINDER OF PAGE INTENTIONALLY LEFT BLANK) hereby declared to be for the benefit of all Lots as a whole, each Lot individually, and all of the

# Unofficial COPY Unofficial COPY Unofficial COPY

UMONTRACIL COPY

UMONTHEIGH COPY

# MARIELOW COPY ARTICLE

Unormalal

# UMORACIONCOPT HOMEOWNERS ASSOCIATION AND ARCHITECTURAL COMMITTEE

ALCOLO COPY Mandatory Membership. Every Owner shall be a member ("Member") of the Summit Park Homeowners Association, a Utah nonprofit corporation, (the "Association"). Membership in the Association shall be mandatory for all Owners of any Lot subjective this Declaration. Membership shall begin immediately and automatically upon becoming an Owner, and shall terminate immediately and automatically upon eeasing to be an Owner.

2.02 <u>One Membership Per Lot</u> An Owner shall be entitled to one (1) membership in the Association for each Lot owned, which membership shall be appurted and to the Lot in which the Owner has the necessary interest, and shall not be separated from the Lot to which it appertains. If title to a Lot is held by more than one person or entity, the membership appurtenant to that Lot shall be shared by all such persons of entities in the same proportionate interests and by the same type of tenancy in which title to the Lot is held.

Personal Obligation and Lien. Each Owner shall, by acquiring win any way 2.03becoming vested with an interest in a Lot, be deemed to covenant and agree to pay the Association the assessments, charges and/or dues set forth in this Declaration, together with any costs of collection and interest thereon. All such amounts shall be, constitute and remain: (a) a charge and continuing lien upon the Lot with respect to which such assessment is made; and (b) the personal obligation of the person who is the Owner of the respective Lot at the time the assessment falls due, No Owner shall exempt himself of his Lot from liability for payment of assessments by abandonment of his Lot. In a voluntary conveyance of a Lot, the grantee shall personally be jointly and severally liable with the grantor for all such unpaid assessments. Date payment fees, interest and costs of collection, including reasonable attorney's fees related thereto, which are assessed to the Lot at the time of conveyance.

2.04 Annual Assessments. The smount and time of payment of somual assessments for each (of shall be determined by the Board of Trustees of the Association, after giving due consideration to the current expenses and future needs of the Association. Written notice of the amount of the annual assessment, including the due date for payment thereof, shall be mailed to every Owner at the mailing address last provided to the Association by each Member. The first annual assessment after the effective date of this Agreement shall not be more than Twenty-Five Dollars (\$25.00) per Wolt? UMARTERON

UMORTERAL

00968111 Page 7 of 17 Summit County

J. COPT

UMONTALION

CORT

CII COTOT

UMONTELEIU Special Assessments. From time to time the Association may impose special assessments upon each Lot for the purpose of defraying, in whole or in part, any expenses necessary or desirable to enable the Association to perform or fulfill its obligations, functions or purposes under this Declaration or its Articles of Incorporation. Any special assessment must receive the prior affirmative consent of at least two-thirds (2/3) of the Members present in person or by written proxy that are entitled to cast a vote at a meeting of the Members duly called for the specific purpose of considering a special assessment. Written notice setting forth the purpose of the meeting shall be sent to all Members at least ter (10) and no more than thirty (30) days prior to the meeting date. Written notice of the amount of any special assessment so approved, including the due date for payment thereof, shall be mailed to every Owner at the mailing address last provided to the Association by each Member.

> 2.06 Effect of Nonpayment and Remedies. Any assessment not paid when due shall, together with interest and costs of collection thereof, be, constitute and remain a continuing lien on the affected Lot; provided, however, that any such lien will be subordinate to the lien or equivalent security interest of any first mortgage on the Lot recorded prior to the date any such assessments became due. If the assessment is not paid in full within sixty (60) days after the date on which it was due, the unpaid amount thereof shall bear interest from the due date until date of payment at the rate of eighteen percent (18%) per annum. The Association may bring an action either against the Owner who is personally hable for the unpaid assessment or to foreclose the lien against the Lot. Any judgment obtained by the Association shall include reasonable attorney's fees, court costs, and each and every expense incurred by the Association in pursuing collection.

Architectural Committee. It is the intent and purpose of this Declaration to impose 2:07 auchitectural, building and use standards of a type and nature which result in uses, structures and improvements which maintain and compliment the present natural beauty and surroundings of the subdivision. Furthermore, the intent and purpose of this Declaration is to ensure that the uses, structures and improvements comply with the covenants, conditions and restrictions set forthin this Declaration. To accomplish these goals, the Owners hereby establish an architectural committee ("Architectural Committee"), which is empowered to oversee and enforce the architectural design standards, and other covenants, conditions and restrictions with respect to improvements upon the Lots, set faith in this Declaration. No improvements of any kind shall be constructed, maintained or allowed to stand upon any Lot without the prior written approval of the Architectural Committee. The absence of such prior written approval by the Architectural Compatitee for any improvements made after the date of this Declaration shall be grounds for injunctive relief regarding the removal of any such improvements. Members of the Architectural Committee shall be selected in accordance with rules established by a majority vote of the Board of Trustees of the Association The Architectural Committee shall review and approve or deny plans submitted to the Architectural Committee pursuant to rules established by a majority vote of the Board of Trustees of the pi .ion. COP UMA AMERICAL COP J. COLON

5

Page 8 of 17 Summit County 00968111

Attel COP

UMONTHEICH COPT JOHN COLONIC The Architectural Committee may, in its sole discretion, by an Variances. affirmative vote of a majority of its members, allow reasonable variances as to any of the provisions set forth in Article III of this Declaration.

ATTEN COLOR

Appealing Disapprovals of Architectural Committee. Any person acquiring title 2209 to any Lot, or any person submitting plans or other requests to the Architectural Committee for approval, by so doing shall be deemed to have agreed and covenanted to follow the following procedure regarding appeals of any disapprovals of the Architectural Committee if the person desires to challenge such disapproval.

The person whose plans or other request has been disapproved by the (a) Architectural Committee shall appeal to the Board of Trustees of the Association. The appeal shall be initiated by the submission of a written statement to the Board of Trustees by the aggrieved person setting forth the grounds for challenging the disapproval of the Architectural Committee. The above written statement must be received by the Board of Trustees no later than thirty (30) calendar days after the date that written notice of the Architectural Committee's disapproval is either personally delivered to the aggrieved person or deposited in the United Stats mail, with first class postage thereon prepaid, addressed to the aggrieved person at the mailing address last provided to the Architectural Committee by that person, of the aggrieved person shall be deemed to have waived any and all rights to challenge the disapproval. A special meeting of the Board of Trustees shall then be convened within sixty (60) calendar days of the date the above written statement is received by the Board of Trustees in order to address the appeal. At the special meeting the aggrieved person shall be given a reasonable opportunity to present written and/or oral arguments as to why the plans or request should be approved. Any member of the Board of Trustees who was also a member of the Architectural Committee at the time the subject disapproval was made shall be disqualified from hearing the appeal to the Board of Trustees. The affirmative vote of at least two-thirds (2/3) of the Board of Trustees (exclusive any members disqualified as set forth above) shall be necessary to overturn a disapproval of the Architectural Committee. The Board of Trustees shall render a decision regarding the appeal within thirty (30) calendar days after the date the special meeting is held, and in the absence of such a decision the Architectural Committee's disapproval shall be deemed to have been upheld by the Board of Trustees.

If the person whose plans or other request has been disapproved by the (b) Architectural Committee desires to challenge a decision of the Board of Trustees to up hold such approval, before any other action may be taken by the aggrieved person, they shall submit the matter to mediation. The mediation shall require the participation of the aggrieved person and such members of the Board of Trustees as have been designated by the istell Colo Board of Trustees as having the power and authority to act on behalf of and bind the Association in the mediation process? The mediation shall occur in either Summit or Salt

6

UMOSTIC

Page 9 of 17 Summit County

ALL COLOR

Coló

Umontelalle Lake County, Vtah, and shall be conducted in accordance with the then-existing rules of the American Arbitration Association. If the parties are unable to mutually agree upon a mediator, one shall be appointed by the American Arbitration Association (or comparable dispute resolution organization mutually agreed upon by the parties who has experience in mediating similar disputes. The mediation shall consist of at least one mediation session with the mediator. All costs of mediation shall be paid by the aggrieved party challenging the subject disapproval

Attended Color

ATTEN COP

La Cal

COLS.

Andlall Color

Trustees and Architectural Committee Not Liable. No member of the Board of 2.10 Trustees or the Architectural Committee shall be liable to any Owner of a Lot or any other individual or entity regarding any action, inaction, approval or disapproval, of any set of plans submitted to the Architectural Committee for review. In the absence of bad faith or malicious actions, the Owners shall have no claim against the Board of Trustees, the Architectural Committee, or any member thereof, as a result of the performance of failure to perform the duties created by this Declaration or the Architectural Committee rules established by the Board of Trustees of the Association. Each Ì Owner has the right to enforce this Declaration against any other Owner, and may seek independent redress if he believes that the Architectural Committee has acted improperly.

The Association shall have the power to enforce the Enforcement Powers. 2.11 provisions of this Declaration by actions in law or equity brought in its own name. The Association shall have the power to retain professional services needed for the enforcement of the provisions of this Declaration, and to incur expenses for that purpose. The Board of Trustees of the Association shall have the authority to compromise claims and litigation on behalf of the Association resulting from the enforcement of this Declaration or the other exercise of its powers. The Board of Trustees of the Association shall have the explusive right to initiate enforcement actions in the name of the Association, however, this shall not limit the rights of individual Owners to personally enforce these covenants in their own name. The Board of Trustees of the Association may appear and represent the interest of the Association at all public meetings concerning any matter of general application and interest to its Members.

2.12 Attorney's Fees. If the Association is required to consult with an attorney for the purpose of collecting past due assessments, or enforcement of other covenants, conditions, or restrictions in this Declaration, the Owner on default or violation agrees to reimburse the Association for its reasonable attorney's fees, whether suit is filed or not. The Association will send written Apotification in the United States mail, registered, postage prepaid, to any Owner in default of violation no less than thirty (30) days prior to a suit being filed. If a suit is filed, the prevailing party shall recover all enforcement costs, including all actual attorney's fees reasonably incurred, whether the action is based on legal or equitable principles of both. If an Owner successfully brings suit against another Owner in order to enforce the covenants, conditions, or restrictions set forth in this Colo Colory Declaration, the Owner in violation agrees to reimburse the Owner for his reasonable attorney's fees and costs ()

Unofficient

00968111 Page 10 of 17 Summit County

UMAGAMENON Violation Notice. The Owner and on contractor shall respond within three (3) working days of receiving any notice from the Architectural Committee regarding any violation or .at the ATTICIDE COP notice that the condition of a site is not in conformity with any provision(s) of this Declaration.

Ancial Color

Attended

Colo

COLÓ

ULUCO

APPENCIE

## PERMITTED AND PROHIBITED LAND **ĐŠĖS AND BUILDING SPECIFIČA<u>TIONS</u>**

ARTICLE III

3.01 Existing Structures, Uses and Improvements Grandfathered Any and all uses, structures and improvements existing as of the date of this Declaration are hereby declared to be express permitted variances from the covenants, conditions and restrictions set forth in this Declaration and shall not be considered violations of this Declaration. However, existing uses, structures and improvements which do not comply with the covenants, conditions and restrictions. set forth in this Declaration shall not be considered as support for the granting of future variances which are similar in nature to these existing uses, structures and improvements which otherwise would be in violation of this Declaration.

Compliance With Zoning Regulations. All Lots shall be occupied or used in a 3.02 manner which is consistent with the municipal zoning regulations and ordinances applicable thereto.

Building Height. No building height shall exceed three (3) stories or thirty-six (36) 3.03 ofeet above finished grade elevation. The complete set of plans (as submitted to the applicable ( Grunicipality for approval) must show the front, all sides, and the rear elevation drawing of the building, with both the natural grade and the finish grade clearly shown and identified with the corresponding topograph footage, on each drawing,

Dwelling Square Footage. No single story dwelling shall be erected or placed on 3.04 any Lot with the space of the dwelling less than one thousand five hundred (1500) square feet on the main floor level, excluding garage, carport, patio and basement. Two (2) or more story dwellings shall have at least one thousand two hundred (1,200) square feet on the main floor level, exclusive of garage, carport, patio, and at least eight hundred (800) square feet finished area on other levels, excluding garage, carport, patio and basement. Variances may be granted dependent on terrain and/or lot size.

Setbacks. No building shall be located on or nearer than twenty-five (25) feet from 3.05 any abutting street's existing edge of asphalt or fifteen (15) feet from any abutting street's right-of-COLOR COLOR way line, whichever is greater. No building shall be located nearer than twelve (12) feet to any side lot line or mearer than twelve (12) feet to any rear lot line.

8

00968111 Page 11 of 17 Summit County

Umoutledial Part Color Garage Every dwelling must have a minimum of a two-car garage and may have a maximum of a four-car garage. Garages may be attached to the dwelling or may be a separate structure. Dwellings may have a carport which will accommodate a maximum of two (2) vehicles in addition to a garage.

Ancial Colo

-M Driveway. Every dwelling must have a paved driveway which can accommodate at 3.07 least two (2) parked vehicles (Variances may be granted with regard to parking capacity, dependent on topography and or lot size.

3.08 Accessory Buildings. All dwellings may include the following accessory buildings and structures (not used for residential occupancy: greenhouses, private swimming pools, pool houses, various sport courts, arbors, pergolas, and storage sheds. Each of these structures must be approved in writing by the Architectural Committee prior to construction

<u>Residential Purposes</u>. The Lots within the subdivision shall be used exclusively for 3.09 single-family residential living purposes, and shall never be occupied or solely used for any commercial or business purpose. Any Owner or their duly authorized agent may rent or lease said Owner's residential building from time to time, however, nightly rentals are prohibited

Landscaping/Re-Vegetation Plan. A landscaping and/or re-vegetation plan must 3.10 be submitted to an approved in writing by the Architectural Committee prior to the beginning of construction All landscaping and/or re-vegetation must be completed within one (1) year of the issuance of a Certificate of Occupancy <sup>C</sup>

3.11 Removal of Trees. No trees shall be removed unless absolutely necessary for the ingress and egress, construction, and reasonable safety considerations of the dwelling and other structures on the Lot without the prior written approval the Architectural Committee

Restoration of Cut and Fill. Owners shall be responsible for the restoration of cut 3.12 and fill slopes between the street(s) and each respective property line within a period of one (1) year from the beginning of construction. All sur of fill slopes shall be restored as per the Owner's landscaping plan for the Lot at the sole expense of the Owner.

Building Completion Time Frame. All exterior construction must be completed 3.13 within a period of one (1) seal from the date construction of the building was started.

Completion Required Before Occupancy. No building on any Ver shall be 3.14 occupied until the Owner of the Lot has completed the building in accordance with, and complied with, all approved plans and specifications, and a Certificate of Occupancy has been issued by the appropriate municipal body.

Stiller.

UNA

Page 12 of 17 Summit County

Stillell Colé

COR

CO

Unofficial COPT VIA CAREFOIL COPT UM ANCIAL COPY Machine Color Notification of Construction Activity. Owners or their contractors shall notify neighboring residence owners of any dangerous proposed construction activities at least two (2) days prior to the commencement of such activities. Blasting shall be permitted only with the prior written consent of the Architectural Committee, and shall only be performed by qualified and insured personnel.

> Construction Maintenance. The Owner and/or their contractor shall regularly 3.16 inspect the site and access roadways, and shall perform whatever clean-up and maintenance is necessary to maintain these areas in a clean, orderly and sightly condition. Burning of scrapflumber or other construction waste materials is strictly forbidden. For sanitary reasons, the owner and/or contractor must provide a regularly serviced portable toilet for the duration de new home construction.

> (I) Construction Time Activity. No exterior construction shall be permitted between 7:00 p.m. and 7:00 a.m.

> Construction Traffic Flow. Construction work and/or activity shall not obstruct the 3.18 flow of residential traffic There shall be at least two (2) of site parking spaces for vehicles at all times during construction work and/or activity on a bet

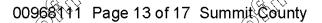
Construction Plan Approval. Prior to the construction of, alteration of, or addition 3.19 to any building, dwelling or other structure, the construction plans and specifications, as well as a plan showing the location of the structure must have been approved in writing by the Architectural Committee regarding quality of workmanship, materials, harmony of external design with existing structures, location with respect to pography and finished grade elevation, and compliance with ( other architectural guidelines

Maintenance. Each Owner shall maintain their Lot, as well as all improvements on 3.20 their Lot, in an attractive and safe manner so as not to detract from the surrounding community. All Owners shall be responsible for keeping such Lots clean in appearance, in good repair, and free from all refuse and fire hazards, including dead and diseased trees.

321 Temporary Structures. No structure of a temporary character, including, but not dimited to, a trailer, mobile home, or home, or a basement tent, shack, garage, barn or other outbuilding, shall be used on any Lot at any time as a residence, either temporary or permanently, No dwelling on any Lot shall be occupied in any manner prior to its completion without prior written approval of the Architectural Committee. No old or second hand structures shall be moved onto any of the Lots without prior written approval of the Architectural Committee. UMONTERON

10

UMORIEICIL COPY



J COLON

COLO .

COPO LIG

UNACTICICIL Location of Storage and Utility Buildings. Location of all storage and utility reliance the storage and utility the storage at a storage Machinelle Color UMONTHEREICH COPY. buildings, as well as refuse containers, air conditioning equipment, mechanical equipment, clothes drying lines tanks of any sort, utility pipes etc., must be placed in such a manner as not to be conspiceous from the frontage street.

> Offensive Trade or Activities. No noxious or offensive trade or activity shall be 3.23 carried on upon any Lot or any part of portion thereof, nor shall anything be done thereon which may become an annoyance or nursance to the occupants of the remaining Lots.

Businesses. No businesses of an industrial nature are allowed on or about any Lot. 3.24 n Color No person will be allowed to operate a business out of a residence unless the business is a professionation service type with low impact regarding traffic and visibility. No construction vehicles of machinery will be allowed to be stored on any Lot unless prior written approval is obtained from the Architectural Committee. No large commercial vehicles or trailers will be stored on any Lot if visible.

Animals and Livestock. No animals, livestock or poultry of any kind, including, but 3.25 not limited to, horses, cattle, sheep, chickens, etc., shalk be raised or kept on any Lot. Dogs, cats and other household pets may be kept provided that they are not kept or maintained for any commercial purpose. Any Qwner who keeps dogs shall maintain suitable facilities to keep said pets confined and not free to roam the neighborhood. All dogs must be leashed whenever the dog is outside the property of its owner.

Fences. No fences walls or hedges shall be allowed on any Lot in excess of a height () 3.26 of six (6) feet unless prior written approval of the Architectural Committee is obtained.

Waste Material. No Lot shall be used or maintained as a dumping ground for trash, 3.27 rubbish, garbage, construction materials, vehicles or other waste. Such trash, rubbish, garbage or other waste shall not be kept except in sanitary containers. All equipment for the storage or disposal of such material must be kept in a clean and sanitary condition and away from public view. No rubbish, trash, construction materials, papers, junk or debris shall be burned upon any Lot.

Recreation Vehicles No automobiles, trucks, motorcycles, trail bikes, snowmobiles, 3.28 Your-wheel-drive vehicles or other motorized vehicles shall be operated on or about any Lot other than on the public roadways, private driveways, and established parking areas. UNDO

11

UMARTERALCOPY

UMAGAMENCI

00968111 Page 14 of 17 Summit County

- A COPY

CORT

COET

CORT

Coll Colest

UMONTHEIGH COP Joff Refell COPY Environmental Pollution. In the interest of public health and sanitation, and so the Lots and all other land in the same locality may be benefitted by a decrease in the hazards of stream pollution and by the protection of water supplies, recreation, wildlife and other public uses thereof, the Owners will not use any Lot for any purpose that would result in the pollution of any stream, wash or any other type of waterway that flows through or adjacent to such Dot by refuse, sewage, oil or gas, or other material that might and to pollute the waters of any such stream or streams or wherwise impair the ecological balance of the surrounding lands

ATTICION COP

Hunting. Any harassment, hunting or other cruelty to any wildlife on the lands or 3.30 in the waters within or bordering any Lot is strictly prohibited. Owners shall be responsible for their children, pets and guests in complying with this provision.

Fire and Fireworks. No open fires or fireworks are allowed on or about any Lot. 3.31 No camping will be allowed on any for without prior written approval from the Architectural Committee.

Signage. No sign of any kind shall be nailed to any tree on any Lot. No signs shall 3.32 be maintained on any Lot except professionally painted signs with not more than six and one-quarter (6.25) square feet of area advertising the property for sale or rent.

**3.33 Duplicate Plans**. No two (2) divellings may have substantially identical exterior designs and/or appearances on any Lots. (0) V

Certified Survey. A copy of the certified survey for a Lot must be submitted to the 3.34 Architectural Committee prior to excavation or construction thereon, and all lot corners must be ŵisibly staked.

Visible Address Numbers. All dwellings on Lots shall have a clearly visible address 3.35 number displayed.  $\bigcirc$ 

3.36 Exterior Lighting. Any light used to illuminate garages, patios, parking areas, or for any other purpose shall be so arranged as to reflect light away from adjacent residences and away from the vision of passing motorists.

ക്

- MA

Specification of Finish Materials. Specifications of exterior finish materials and 3.37 colors must be submitted to and approved in writing in advance of use by the Architectural Committee. If all finish materials and colors have not been determined at the time of plan submission, samples must be submitted prior to installation of such materials. In the event the Owner or their contractor fails to submit color samples prior to application, said Owner shall be TO FILCION CON COLO COLOR solely responsible for any non-compliance and costs of removal. Cole

12

Page 15 of 17 Summit County

ATTICION COP

UMORALEICHCOPT Joseph Coll Colory Specification of Exterior Materials. All exterior material shall be new and, except for the roof, shall be made of natural wood, stope, brick, used brick, or stucco; any other exterior material must be approved in writing in advance of use by the Architectural Committee. The use of cinder block as exterior finishing is prohibited. The use of T-111 siding is prohibited.

ATHENEL COP

COLE

COLOS

AMERICAL

C, ch

Neighborhood Compatibility. No structure or improvement shall be permitted that 3.39 is not compatible and in harmony with existing structures and improvements, and the natural beauty of the land surrounding the Lots. The design of a dwelling must be compatible with the Lot upon which it is being built. (A) dwelling shall not be placed so high or so low on a Lot that (tocauses problems with adjoining Lots. In reviewing and approving plans and specifications for adwelling, the Architectural Committee shall strive to establish and maintain a community with an alpine appearance to it, including, but not limited to, requiring a minimum of a 6/12 pitch regarding the roof of any dwelling, provided that the Architectural Committee may grant a variance regarding the 6/12 pitch of greater requirement if the subject awelling is otherwise in harmony with the appearance of an alpine community. <u>%(0</u>

Roofing. Metal or fire retardant shingles are recommended, or architectural grade 3.40asphalt shingles, having at least a thirty (30) year guarantee may be used. Any other rooting materials must be approved in writing by the Architectural Committee prior to installation Asphalt shingles must meet or exceed the specifications of the GAF "Timberline" series with an approximate weight of two bundred ninety (290) pounds. Wood shake shingles are prohibited because of rapid deterioration and fire hazard in the alpine environment. The use of galvanized roofing is prohibited.

Construction Disturbance Fencing. Whenever a dwelling or other structure is to beconstructed upon any Lot, prior to the commencement of any construction activity an orange (or () other brightly colored) construction fence shall be erected upon the Lot which clearly identifies the limits of disturbance to the Lot resulting from the construction. UMO

## GENERAL PROVISIONS

COPT

Page 16 of 17 Summit County

<u>ARTICLE IV</u>

afficient copy <u>Amendments</u> Except as expressly stated otherwise in this Declaration or required by law, this Declaration is subject to amendment only upon the affirmative vote of Owners of record owning more than fifty percent (50%) of the Lots subject to this Declaration. Any and all amendments or other modifications of this Declaration must be in writing and recorded in the office nit ( Veros horsen and the second of the Summit County Recorder. UMOMBELOW COLOS COLOS J. COLOT

13

00968111

UMONTECOL Successors and Assigns. This Declaration and all the terms and provisions hereof shall be binding upon the Owners, their respective legal representatives, heirs, successors and assigns.

Attelal Copy

Coll Colory

00968111 Page 17 of 17 Summit County

ATTENDICOPY

CORT

0000

Coll Coles

ATTENDICOPY

**`4.03**` Counterparts. This Declaration may be executed in one or more counterparts, each of which, together with counterparts executed by the Owners, shall constitute one and the same Koriginal instrument.

4.04 Captions and Pronouns. Captions contained in this Declaration are inserted only as a matter of convenience and for reference, and in no way do they define, limit or describe the scope of this Declaration or the intent of any provision hereof. Whenever the singular number is used in this Declaration and when required by the context, the same shall include the plural, and the masculine gender shall include the feminine and neuter genders, and the word Sperson" shall include corporation, partnership, firm, association or other entity.

No Waiver. No delay or omission in the exercise of any power, remedy or right d or otherwise available to the Association or an Owner shall impair or affect the tion or any Owner to exercise the same. Any other 4.05 herein provided or otherwise available to the Association or an Owner shall impair or affect the right of the Association or any owner to exercise the same. Any extension of time or other indulgence granted to an Owner hereunder shall not otherwise alter or affect any power, remedy erright of any other Owner or the Association, or the obligations of the Owner to whom such extension or indulgence is granted.

**43)** Severability. If any provision of this Declaration, or the application of such provision to any person or circumstance, shall be held invalid, the remainder of this Declaration, or othe application of such provision to persons or circumstances other than those as to which it is held invalid, shall not be affected thereby.

IN WITNESS WHEREOF, the undersigned parties have consented to the foregoing Amended and Restated Declaration of Restrictive Covenants for Summit Park Subdivision, effective .ate si UMORTHEIGHCORY UMONTRENON UMACTICICII COPY as of the date set forth above.

14

UMONTELOILCOPY

UMONTREICHLCOPY